## **NOTICE!!**

These documents have been scanned!

Do not place un-scanned documents beneath this notice!

Do not remove this notice from this file!

GPO Jacket No. 560-102 Print Order 61540 Rise Business Services, LLC Job=AZ15 5/17/2019



Box Number= AZ15060



Claim Begin-End: AMC406308-AMC406308

1 Initial Receipt



# United States Department of the Interior Bureau of Land Management

LANDS/RECREATION & PLANNING ONE N CENTRAL AVE PHOENIX, AZ 85004 -2203

Phone:

Receipt

No:

2305341

Transaction #: 2378365
Date of Transaction: 03/07/2011

CUSTOMER: WAR 23 2011 PHILIP C WHITEHEAD
PO BOX 13
KIRKLAND, AZ 86332-0013 US

LINE #	QTY	DESCRIPTION	REMARKS	UNIT PRICE	TOTAL
1	1.00	LOCATABLE MINERALS / MINING CLAIMS- NEW,UNADJUD, ONE OR MORE AUTH NOS / NEW MINING CLAIM PROCESSING FEE \$15 CASES: AMC406308/\$15.00		- n/a -	15.00
2		LOCATABLE MINERALS / MINING CLAIMS- NEW,UNADJUD, ONE OR MORE AUTH NOS / NEW MINING CLAIM LOCATION FEE \$34 CASES: AMC406308/\$34.00		- n/a -	34.00
3		LOCATABLE MINERALS / MINING CLAIMS- NEW,UNADJUD, ONE OR MORE AUTH NOS / NEW MINING CLAIM MAINT FEE \$140 CASES: AMC406308/\$140.00		- n/a -	140.00
			ТОТА	L:	\$189.00

		PAYMENT INFORMATION		
1	AMOUNT:	189.00	POSTMARKED:	03/03/2011
	TYPE:	CHECK	RECEIVED:	03/07/2011
	CHECK NO:	1820		
	·	WHITEHEAD, PHILIP PO BOX 13 KIRKLAND AZ 86332-0013 US		

	REMARKS	
li .	KEMAKKS	

This receipt was generated by the automated BLM Collections and Billing System and is a paper representation of a portion of the official electronic record contained therein.

## **NOTICE!!**

# These documents have been scanned! Do not place un-scanned documents beneath this notice! Do not remove this notice from this file!

GPO Jacket No. 560-102 Print Order 61540 Rise Business Services, LLC Job=AZ15 5/17/2019

Box Number= AZ15060

Claim Begin-End: AMC406308-AMC406308

2 Correspondence



# NO DOCUMENTS FOUND

NO DOCUMENTS FOUND

## **NOTICE!!**

These documents have been scanned!

Do not place un-scanned documents beneath this notice!

Do not remove this notice from this file!

GPO Jacket No. 560-102 Print Order 61540 Rise Business Services, LLC Job=AZ15 5/17/2019



Box Number= AZ15060



Claim Begin-End: AMC406308-AMC406308

3 Transfers



# NO DOCUMENTS FOUND

NO DOCUMENTS FOUND NO DOCUMENTS FOUND

## **NOTICE!!**

These documents have been scanned!

Do not place un-scanned documents beneath this notice!

Do not remove this notice from this file!

GPO Jacket No. 560-102 Print Order 61540 Rise Business Services, LLC Job=AZ15 5/17/2019



Box Number= AZ15060



Claim Begin-End: AMC406308-AMC406308

4 Miscellaneous



# AMC406308

Authorized Date 09/18/2018

AZ BLM REFUND \$10, TO PHILIP C. WHITEHEAD; FOR Instructions to Accounts PAYMENT RECEIVED WITH THE 2019 WAIVER, ON AMC406308, RECEIPT #4211555. PB 602-417-9360.

Login ID5957 Entry Date09/18/2018 Total Amount\$10.00

#### DEPARTMENT OF THE INTERIOR **BUREAU OF LAND MANAGEMENT** MINING CLAIMS

(LIVE) Serial Register Page

Run Date/Time: 9/18/2018 12:12 PM Page 1 Of 2 01 05-10-1872;017STAT0091;30USC26,28,34 **Total Acres** Serial Number Case Type384101: LODE CLAIM 20.660 AMC406308 Claim Name: UNCLE JOHN Commodity: Case Disposition: ACTIVE Lead File Number Required Maintenance Fee: 155.00 AMC406308 Name & Address Interest Relationship WHITEHEAD PHILIP PO BOX 13 KIRKLAND AZ 86332-0013 CLAIMANT Mer Twp Rng Sec Quadrant District County / State 14 0110N 0040W 023 HASSAYAMPA FIELD OFFICE SE AZ YAVAPAI 14 0110N 0040W 026 HASSAYAMPA FIELD OFFICE **NENW** YAVAPAI AZ Code **Action Text Act Date Action Remarks Receipt Number** 403 LOCATION DATE 01/24/2011 395 RECORDATION NOTICE RECD 03/07/2011 1 2305341 483 SMALL MINER CERT FILED 08/06/2018 2019 480 **EVID OF ASSMT FILED** 07/12/2018 2018 4211555 483 SMALL MINER CERT FILED 08/07/2017 2018 480 **EVID OF ASSMT FILED** 2017 08/07/2017 3926754 483 07/05/2016 SMALL MINER CERT FILED 2017 480 **EVID OF ASSMT FILED** 07/05/2016 2016 3600008 483 SMALL MINER CERT FILED 08/10/2015 2016 480 EVID OF ASSMT FILED 08/10/2015 2015 3364065 483 SMALL MINER CERT FILED 2015 09/02/2014 480 **EVID OF ASSMT FILED** 08/18/2014 2014 3105532 481 08/18/2014 NOTICE OF INTENT TO HOLD 2014 3105532 07/12/2013 483 SMALL MINER CERT FILED 2014 480 **EVID OF ASSMT FILED** 07/12/2013 2013 2831769 483 SMALL MINER CERT FILED 2013 06/25/2012 06/25/2012 480 **EVID OF ASSMT FILED** 2012 2596887 483 SMALL MINER CERT FILED 08/15/2011 2012 480 EVID OF ASSMT FILED 08/15/2011 2011 2404590 03/07/2011 484 LOCATION YEAR / MAINTENANCE FEE 2011 2305341 379 REFUND AUTHORIZED 09/18/2018 \$10;PMT ON 2019 WVR 4211555 392 MONIES RECEIVED 07/12/2018 \$10.00;1 4211555 113 ADDITIONAL INFO RECEIVED 10/19/2017 2018WAIVER CORRECTION

WAIVER CORRECTION REQ

3926754

3600008

3364065

2831769

2596887

\$10;OVERPAYMENT

\$10; OVERPAYMENT

\$10;OVERPAYMENT

481;2013

481:2012

AMC406308;

10/11/2017

10/05/2017

09/08/2016

09/16/2015

07/12/2013

06/25/2012

06/06/2011

03/07/2011

393

379

379

379

488

488

669

501

**DECISION/NOTICE ISSUED** 

**REFUND AUTHORIZED** 

**REFUND AUTHORIZED** 

REFUND AUTHORIZED

ASSMT DOC RECEIVED

ASSMT DOC RECEIVED

LAND STATUS CHECKED

ACCT ADV IN LEAD FILE

#### DEPARTMENT OF THE INTERIOR **BUREAU OF LAND MANAGEMENT** MINING CLAIMS

(LIVE) Serial Register Page

Run Date/Time: 9/18/2018 12:12 PM

02/25/2011 404

COUNTY RECORDATION

0;4790;572

Page 2 Of 2

Line Nr

Remarks

0001

2018 WAIVER ON EXPIRED FORM-CORRECTION REQ

07/09/2018 11 57 AM Page: 1 of A Leslie M. Hoff OFFICIAL RECORDS OF YAVAPAI COUNTY \$15.00 When Récorded, Retyrn Document to: hiliD WhitehEAd 406308 ☐ Check here is this is a change of address. Telephone: E-mail address: AFFIDAVIT OF PERFORMANCE OF ANNUAL WORK 1. State of Arizona, County of BLM Date Stamp 3. Reside at (Address) \_ being duly sworn, depose and say that I am a citizen of the United States more than eighteen years of age, and that all of the facts set forth in this affidavit, subject to the provisions and penalties of 18 U.S.C. 1001 pertaining to the filing of false, fictitious, or fraudulent statements with the United States, are true and correct according to the best of my knowledge, information and belief. 4. Owner's name and address (If not shown in Items 1-3 above). 5. That I am personally acquainted with the mining claim(s). The work and improvements were made by and at the expense of the owner(s) of said claim(s). Said contiguous group of claims, listed on this document, are situated in the VAVADAI (optional) Mining District; County, Arizona. AMC COUNTY RECORDER Line CLAIM/SITE NAME **TWP** RNG SEC NUMBER DATA (If available) No. Uncle John 406308 IIN 1 W 23, 24 2 3 4 5 6

2018-0034989

Page: 1 of 4

Form: MCF108 Revised June 2005 Page 1 of 2

SEE ALACHED WAIVER #4

			BLM Date Stamp	X. AF	RECEIVED BLM AZ STATE DEFICE
7					
8					
9					
10					
7. That	the following purpose the work and it	persons were employed to performed were:	orm the work and improvement  Repair on W.	s described herein: _	
	(	SWORN TO before me a Nota	ry Public this 9 da	y of Tuly 20	18
By:	Holens Public He	lexe Eshox	Philip. Whitehe	HELENE I Notary Publi YAVAF My Comi	E. SCHAFFER ic-State of Arizona PAI COUNTY mission Expires y 15, 2020
Arizona	of Land Mana a State Office .blm.gov	agement	No. of Claims: Check No.: Receipt No.: For BLM Use Only	Init.	i

Form: MCF108 Revised June 2005 Page 2 of 2

This form is available from the Arizona Department of Mines & Mineral Resources and may be reproduced.



PHOENIX AZ 852 IN ILL 2018 PHAL



HOENIX, ARIZON Bureau of Land Management One N Central Aug - Suite 800 Phocuix, AZ 85004-4427

Alw Mining Claims

BECC4-441625

# **United States Department of the Interior Bureau of Land Management**

Receipt

DIV OF LANDS, MINRLS & ENERGY ONE N CENTRAL AVE PHOENIX, AZ 85004 -4427 Phone: 602-417-9200

No:

4211555

Transaction #: 4326619

**Date of Transaction:** 07/13/2018

**CUSTOMER:** 

PHILIP C WHITEHEAD

PO BOX 13

KIRKLAND, AZ 86332-0013 US

LINE #	QTY	DESCRIPTION	REMARKS	UNIT PRICE	TOTAL	A Authorit
1	1.00	LOCATABLE MINERALS / MINING CLAIMS- NOT NEW-UNADJUD,ONE AUTH NO. ONLY / MINING CLAIM MONEY RECEIVED CASES: AMC406308/\$20.00	POL 2018/1 WAV	- n/a -	20.00	4/18/18

TOTAL: \$20.00

AC 379

		PAYMENT INFORMATION	ENTERED SEP 1 8 2018
1	AMOUNT:	20.00	POSTMARKED: N/A
	TYPE:	CHECK	RECEIVED: 07/12/2018
	CHECK NO:	3338	
	NAME:	WHITEHEAD, PHILIP C	
		PO BOX 13	
		KIRKLAND AZ 86332-0013 US	

#### REMARKS

MAINTENANCE FEE WAIVER CERTIFICATION FORM IS EXPIRED/PLEASE COMPLETE NEW <del>FOR</del>-ENCLOSED AND RETURN ASAP

This receipt was generated by the automated BLM Collections and Billing System and is a paper representation of a portion of the official electronic record contained therein.

FORM



Please Lucord
Enclosed Chaim
Notice
Thanks

**Helping Our Heroes** 

## **NOTICE!!**

These documents have been scanned! Do not place un-scanned documents beneath this notice! Do not remove this notice from this file!

> GPO Jacket No. 560-102 Print Order 61540 Rise Business Services, LLC Job=AZ15 5/17/2019



Box Number= AZ15060



Claim Begin-End: AMC406308-AMC406308

5 Annual Filings



For 3830-2 (January 2017)

### UNITED STATES DEPARTMENT OF THE INTERIOR

# **BUREAU OF LAND MANAGEMENT** MAINTENANCE FEE WAIVER CERTIFICATION

FORM APPROVED OMB NO. 1004-0114 Expires: January 31, 2020

#### SEE INSTRUCTIONS ON PAGE 2

This small miner waiver is filed for the assessment year beginning on September 1, 2010 and ending on September 1, 2020

The undersigned and all related parties owned ten or fewer mining claims, mill, or tunnel sites located and maintained on Feuera ands in the United States of America on September 1,2019

The undersigned have performed the assessment work required by law for each mining claim listed prior to filing this waiver and understand that by filing this form, the undersigned must file an affidavit of assessment work with the Bureau of Land Management (BLM) by the December 30th following the filing of this waiver.

4. The undersigned understand that if the assessment work obligation has not yet come due under 30 U.S.C. 28 (for those claims in their first assessment year only), a notice of intent to hold reciting this condition must be recorded by the December 30th following the filing of this waiver.

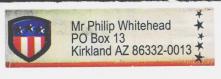
The undersigned understand that mill and tunnel sites may also be listed on this waiver and be waived from payment of the maintenance fee, and that a notice of intent to hold for these sites is required to be filed with the BLM by the December 30th following the filing of this waiver.

The undersigned understand and acknowledge that pursuant to 43 U.S.C. 1212 and 18 U.S.C. 1001, the filing or recording of a false, fictitious, or fraudulent document with the BLM may result in a fine of up to \$250,000, a prison term not to exceed five years, or both.

7. The mining claims, mill or tunnel sites for which this waiver from payment of the maintenance fees is requested are:

(Continued on page	ge 2)	L1112/025		
NW.A	(Owner's Mailing Address)	(City)	(State)	(Zip Code)
	(Owner's Name - Please Print)	(Ow	mer's Signature)	
	(Owner's Mailing Address)	(City)	(State)	(Zip Code)
	(Owner's Name - Please Print)		/ner's Signature)	
	(Owner's Mailing Address)	(City)	(State)	(Zip Code)
	(Owner's Name - Please Print)	ED SEP 0 9 2019	vner's Signature)	
	(Owner's Mailing Address)	(City)	(State)	(Zip Code)
PO	Box 13	Kirkland		86332
	(Owner's Name - Please Print)	Ow	vner's Signature)	
The owner(s) (cla	1 What to head	Della Dest	John .	
	aimants) of the above mining claims and sites are:	-^	1/1	
10.			N	****
8. 9.			Q ₩ A <b>N</b>	0
7.			NIX. ARIZON	
6.		a	AF	A
5.			× -	67 G
4.			2	No.
3.			PH PH	
2.			150-	CD
1. Une	ele John	1 AMC	406308	
	CLAIM OR SITE NAME	BLM RI	ECORDATION SERIA	TUNOMBEK

# 4500000



PHOENIX AZ SEZ CZ AJG ZOJE PN 6 L USAFOREVER.

BLM AZ STATE OFFICE

2018 AUG - 6 P 2: 29

PHOENIX. ARIZONA

Bureau of Land Managment 1 North Control Ave - Suite 300

Phoenix, AZ 85004-4427

Form 3830-2 (January 2017)

#### UNITED STATES DEPARTMENT OF THE INTERIOR BUREAU OF LAND MANAGEMENT

FORM APPROVED OMB NO. 1004-0114

## Expires: January 31, 2020

BLM RECORDATION SERIAL NUMBER

#### MAINTENANCE FEE WAIVER CERTIFICATION

#### SEE INSTRUCTIONS ON PAGE 2

- This small miner waiver is filed for the assessment year beginning on September 1, 2018 and ending on September 1, 2019.
- The undersigned and all related parties owned ten or fewer mining claims, mill, or tunnel sites located and maintained on Federal lands in the United States of America on September 1, 2018
- The undersigned have performed the assessment work required by law for each mining claim listed prior to filing this waiver and understand that by filing this form, the undersigned must file an affidavit of assessment work with the Bureau of Land Management (BLM) by the December 30th following the filing of this waiver.
- The undersigned understand that if the assessment work obligation has not yet come due under 30 U.S.C. 28 (for those claims in their first assessment year only), a notice of intent to hold reciting this condition must be recorded by the December 30th following the filing of this waiver.
- The undersigned understand that mill and tunnel sites may also be listed on this waiver and be waived from payment of the maintenance fee, and that a notice of intent to hold for these sites is required to be filed with the BLM by the December 30th following the filing of this waiver.
- The undersigned understand and acknowledge that pursuant to 43 U.S.C. 1212 and 18 U.S.C. 1001, the filing or recording of a false, fictitious, or fraudulent document with the BLM may result in a fine of up to \$250,000, a prison term not to exceed five years, or both.
- The mining claims, mill or tunnel sites for which this waiver from payment of the maintenance fees is requested are:

CLAIM OR SITE NAME

1.	Unce John		AMC	40630	8
2.					
3.				2018 PHC	CD
4.				100	X >
5.				2018 AUG -1	NITI
6.				× -6	RECEI TA
7.		TELEPI, EL FEREN		70 70	AA
8.				ARIZONA	್ಲಿಂ
9.				N N	77
10.			0	100	<del>O</del>
The owner(s) (claimants  Philip  Box 13	of the above mining claims and sites are:  Whitehead		Date		
initia	(Owner's Name - Please Print)	— — — — — — — — — — — — — — — — — — —	Owner	's Signature)	
Ray 17	(Owner 3 Ivane Trease I Int)	Kirl	loud	22	2/332
€VX 75	(Owner's Mailing Address)	((	City)	(State)	(Zip Code)
	(Owner's Name - Please Print)		(Owner	's Signature)	
	(Owner's Mailing Address)	(0	City)	(State)	(Zip Code)
	(Owner's Name - Please Print)		(Owner)	's Signature)	
	(Owner's Mailing Address)	(C	City)	(State)	(Zip Code)
E 2	10 2	U83	EA		
	(Owner's Name - Please Print)	NIE	3 2	s Signature)	
- CI	S 0	SEP 05 2	2018		
	(Owner's Mailing Address)	h te	City)	(State)	(Zip Code)
(Continued on page 2)	Q-	BY:			M

(Owner's Name - Please Print)	(Owne	er's Signature)	
(Owner's Mailing Address)	(City)	(State)	(Zip Code)
(Owner's Name - Please Print)	(Owne	er's Signature)	
(Owner's Mailing Address)	(City)	(State)	(Zip Code)
(Owner's Name - Please Print)	(Owne	er's Signature)	
(Owner's Mailing Address)	(City)	(State)	(Zip Code)
(Owner's Name - Please Print)	(Owne	r's Signature)	
(Owner's Mailing Address)	(City)	(State)	(Zip Code)

18 U.S.C. 1001 and 43 U.S.C. 1212 make it a crime for any person knowingly and willfully to make to any department or agency of the United States any false, fictitious or fraudulent statements or representations as to any matter within its jurisdiction.

## 80 8

#### INSTRUCTIONS

- 1. This certification is made under the provisions of 43 U.S.C. § 1744 and 30 U.S.C. §28-28k and the regulations thereunder (43 CFR Part 3830).
- 2. The claimant(s) must fill in the dates in paragraph 1 for the beginning and ending of the assessment year for which this waiver is sought.
- 3. The claimant(s) must fill in the date in paragraph 2 for the beginning of the assessment year for which this waiver is sought.
- 4. All claim and site names and BLM serial numbers must be listed for the mining claims, mill sites, and tunnel sites for which the waiver is sought.
- 5. All owners of the mining claims, mill sites, and tunnel sites and their addresses must be given.
- 6. This waiver form must be signed by all the claimants or their designated agent, in original form. If an agent is designated, a notarized designation of agent, signed by all of the claimants with proper address given, must be submitted with this waiver.
- 7. This form must be filed no later than September 1st for the upcoming assessment year in the BLM State Office where the mining claims or sites are recorded, or the waiver cannot be granted by the BLM. (Example: To obtain a waiver for the assessment year 2012, which begins on September 1, 2011, you must qualify for and file for a waiver no later than September 1, 2011, in the proper BLM State Office.)
- 8. For all mining claims which require assessment work, you must record an affidavit of labor on or before the December 30th immediately following the filing of this waiver. For all other mining claims or sites waived, you must record a notice of intent to hold on or before the December 30th immediately following the filing of this waiver.
- 9. Mill and tunnel sites may also be listed on this waiver and be waived from payment of the maintenance fee. A notice of intent to hold for these sites is required to be filed by the December 30th following the filing of this waiver.



Form 3830-2 (October 2013)

#### JITED STATES DEPARTMENT OF THE INTERIOR BUREAU OF LAND MANAGEMENT



406308

FORM APPROVED OMB NO. 1004-0114 Expires: October 31, 2016

BLM RECORDATION SERIAL NUMBER

406 303

# MAINTENANCE FEE WAIVER CERTIFICATION

### SEE INSTRUCTIONS ON PAGE 2

This small miner waiver is filed for the assessment year beginning on September 1, 2018 and ending on September 1, 2019 The undersigned and all related parties owned ten or fewer mining claims, mill, or tunnel sites located and maintained on Federal lands in the United States

The undersigned have performed the assessment work required by law for each mining claim listed prior to filing this waiver and understand that by filing this form, the undersigned must file an affidavit of assessment work with the Bureau of Land Management (BLM) by the December 30th following the filing of this waiver.

The undersigned understand that if the assessment work obligation has not yet come due under 30 U.S.C. 28 (for those claims in their first assessment year only), a notice of intent to hold reciting this condition must be recorded by the December 30th following the filing of this waiver.

The undersigned understand that mill and tunnel sites may also be listed on this waiver and be waived from payment of the maintenance fee, and that a notice of intent to hold for these sites is required to be filed with the BLM by the December 30th following the filing of this waiver.

The undersigned understand and acknowledge that pursuant to 43 U.S.C. 1212 and 18 U.S.C. 1001, the filing or recording of a false, fictitious, or fraudulent document with the BLM may result in a fine of up to \$250,000, a prison term not to exceed five years, or both.

The mining claims, mill or tunnel sites for which this waiver from payment of the maintenance fees is requested are:

CLAIM OR SITE NAME

Uncle John

3.		- <del>D</del>	
ļ.	- H	20.0	W.
		\$ NX	
	= = = = = = = = = = = = = = = = = = = =	N COR	
	P	マ州国	are and
	Z	TO MA	
	PHOENIX. ARIZONA	5 T	
0.	A	5	4
			1
he owner(s) (claimants) of the above mining claims and sites are:		1////	
Philip Whitehead	(x /// //a=		
Po Box 13  Owner's Name - Please Print)	- / Wen Det	ILI	<u>_</u>
Po Box 13	(Owner)	s Signature)	0.1
(Owner's Mailing Address)	KIVKIAND	AZ	84332
	(City)	(State)	(Zip Code)
(Owner's Name - Please Print)			
Trease Film)	(Owner's	s Signature)	
(Owner's Mailing Address)	(Cir.)		
(Owner's Mailing Address)	(City)	(State)	(Zip Code)
	(City)	(State)	(Zip Code)
(Owner's Mailing Address)  (Owner's Name - Please Print)		(State)	(Zip Code)
(Owner's Name - Please Print)	(Owner's		(Zip Code)
			(Zip Code)
(Owner's Name - Please Print)  (Owner's Mailing Address)	(Owner's	Signature)	
(Owner's Name - Please Print)	(Owner's (City)	Signature) (State)	
(Owner's Name - Please Print)  (Owner's Mailing Address)	(Owner's (City)	Signature)	

(Owner's Name - Please Print)	(Owr	ner's Signature)	
(O ) M. W (O			
(Owner's Mailing Address)	(City)	(State)	(Zip Code
(Owner's Name - Please Print)	(Own	er's Signature)	
(Owner's Mailing Address)	(City)	(State)	(Zip Code)
(Owner's Name - Please Print)	(Own	er's Signature)	
(Owner's Mailing Address)	(City)	(State)	(Zip Code)
(Owner's Name - Please Print)	(Owne	er's Signature)	
(Owner's Mailing Address)	(City)	(State)	(Zip Code)

. 1001 and 43 U.S.C. 1212 make it a crime for any person knowingly and willfully to make to any department or agency of the United States any false, fictitious or fraudulent statements or representations as to any matter within its jurisdiction.

#### **INSTRUCTIONS**

- 1. This certification is made under the provisions of 43 U.S.C. § 1744 and 30 U.S.C. §28-28k and the regulations thereunder (43 CFR Part 3830).
- 2. The claimant(s) must fill in the dates in paragraph 1 for the beginning and ending of the assessment year for which this waiver is sought.
- 3. The claimant(s) must fill in the date in paragraph 2 for the beginning of the assessment year for which this waiver is sought. 4. All claim and site names and BLM serial numbers must be listed for the mining claims, mill sites, and tunnel sites for which the waiver is sought.
- 5. All owners of the mining claims, mill sites, and tunnel sites and their addresses must be given.
- 6. This waiver form must be signed by all the claimants or their designated agent, in original form. If an agent is designated, a notarized designation of agent, signed by all of the claimants with proper address given, must be submitted with this waiver.
- This form must be filed no later than September 1st for the upcoming assessment year in the BLM State Office where the mining claims or sites are recorded, or the waiver cannot be granted by the BLM. (Example: To obtain a waiver for the assessment year 2012, which begins on September 1, 2011, you must qualify for and file for a waiver no later than September 1, 2011, in the proper BLM State Office.)
- For all mining claims which require assessment work, you must record an affidavit of labor on or before the December 30th immediately following the filing of this waiver. For all other mining claims or sites waived, you must record a notice of intent to hold on or before the December 30th immediately following the filing of this waiver.
- 9. Mill and tunnel sites may also be listed on this waiver and be waived from payment of the maintenance fee. A notice of intent to hold for these sites is required to be filed by the December 30th following the filing of this waiver.



MAIL TO: Philip Whitehead

Box 13

Kirkland, AL 84332

Form 3830-2 (March 2007) UNITED STATES DEPARTMENT OF THE INTERIOR BUREAU OF LAND MANAGEMENT

# M

FORM APPROVED OMB NO. 1004-0114 Expires: February 28, 2010

mc 406308

#### MAINTENANCE FEE WAIVER CERTIFICATION

#### SEE INSTRUCTIONS ON REVERSE

- 1. This small miner waiver is filed for the assessment year beginning at noon on September 1, 2017 and ending at noon on September 1, 2018
- 2. The undersigned and all related parties owned ten or fewer mining claims, mill, or tunnel sites located and maintained on Federal lands in the United States of America on September 1, 2017
- 3. The undersigned have performed the assessment work required by law for each mining claim listed prior to filing this waiver and understand that by filing this form; an affidavit of assessment work must be recorded by the December 30th following the filing of this waiver.
- 4. The undersigned understand that if the assessment work obligation has not yet come due under 30 U.S.C. 28 (for those claims in their first assessment year only); a notice of intent to hold reciting this condition must be recorded by the December 30th following the filing of this waiver.
- 5. The undersigned understand that mill and tunnel sites may also be listed upon this waiver and be waived from payment of the maintenance fee; and that a notice of intent to hold for these sites is required to be recorded by the December 30th immediately following the filing of this waiver.
- 6. The undersigned understand and acknowledge that pursuant to 43 U.S.C. 1212 and 18 U.S.C. 1001; the filing or recording of a false, fictitious, or fraudulent document with the Bureau of Land Management may result in a fine of up to \$250,000, a prison term not to exceed five years, or both.

	CLAIM OR SIT	E NAME		BLM RE	CORDATION SERIAL NUMBE
Uncle.	John			VAMC	406308
	1 - 1 1 7				
					20
					0 7 5
					AUG NE
					2/m/AA
).				1	1 7/4 /5
	s Name - Please Print)		1/0 1/14	/ Wwner	s Signature)
Box 13 Kirk And (St	reet or P.O. Day (State)	<u>2433 Z</u> (Zip Code)			
Kirk And (St (City)	H	(Zip Code)		(Owner	's Signature)
(City) (St	(State)	(Zip Code)	· · · · · · · · · · · · · · · · · · ·	(Owner	's Signature)
(City) (St	(State) s Name - Please Print)	(Zip Code)		(Owner	's Signature)
(City) (St	(State) s Name - Please Print) reet or P.O. Box)	(Zip Code)			
(City) (St	(State)  s Name - Please Print)  reet or P.O. Box)  (State)	(Zip Code)	ENTERI	ED SEP 0	s Signature)
(City) (St	(State)  s Name - Please Print)  reet or P.O. Box)  (State)  s Name - Please Print)	(Zip Code)	63	(Owner) ED SEP 0	s Signature) AC247 6 2017 Exp Form
(City) (St	(State)  s Name - Please Print)  reet or P.O. Box)  (State)  s Name - Please Print)  reet or P.O. Box)	(Zip Code)	63	(Owner) ED SEP 0	s Signature)

(Owner's Name - Please Print)	(Own	er's Signature)	
(Street or P.O. Box)	(City)	(State)	(Zip Code)
(Owner's Name - Please Print)	(Own	er's Signature)	
(Street or P.O. Box)	(City)	(State)	(Zip Code)
(Owner's Name - Please Print)	(Own	er's Signature)	
(Street or P.O. Box)	(City)	(State)	(Zip Code)
(Owner's Name - Please Print)	(Own	er's Signature)	
(Street or P.O. Box)	(City)	(State)	(Zip Code)
DICTRY	UCTIONS		
<ol> <li>This certification is made under the provisions of § 1744 of Title 43 and § 28-28k of Title 30 of the United States Code; and the regulations thereunder (43 CFR Part 3830).</li> <li>The claimant(s) must fill in the dates in paragraph 1 for the beginning and ending of the assessment year for which this waiver is sought.</li> <li>The claimant(s) must fill in the date in paragraph 2 for the beginning of the assessment year for which this waiver is sought.</li> <li>All claim and site names and Bureau of Land Management (BLM) serial numbers must be listed for the mining claims, mill sites, and tunnel sites for which the waiver is sought.</li> <li>All owners of the mining claims, mill sites, and tunnel sites and their addresses must be given.</li> <li>This waiver form must be signed by all the claimants or their designated agent, in original form. If an agent is designated, a notarized designation of agent, signed by all of the claimants with proper address given, must be submitted with this waiver.</li> </ol>	7. This form must be filed no assessment year in the BLM St recorded, or the waiver cannot waiver for the assessment year 1999, you must qualify for an 1999, in the proper BLM State C  8. For all mining claims which affidavit of labor on or before filing of this waiver. For all crecord a notice of intent to hol following the filing of this waiv  9. Mill and tunnel sites may also payment of the maintenance for required to be filed by the December 1999.	be granted by the BLM. (E. 72000, which begins at no and file for a waiver no late Office).  require assessment work, yethe December 30th immediate on or before the December.  be listed upon this waiver see. A notice of intent to he	example: to obtain a soon on September 1, or than September 2, or than September 3, or than September 1, or than S
NOTICE/BURDEN I	HOURS STATEMENT		
The Privacy Act of 1974, as amended, and the regulation in 43 CFR 2.48(d) provide that you be furnished the following information in connection with the information required by this certification of waiver from rental fees.  AUTHORITY: 30 U.S.C. 28-28k; 43 U.S.C. 1201, 1457, 1740, and 1744; and 43 CFR 3830.	The Paperwork Reduction Act of 19. This information is being collected for a waiver from the payment of established in 30 U.S.C. 28f and the response to this request is required.	to allow the BLM to dete \$100 per mining claim or e implementing regulations	rmine if you qualify site maintenance fee at 43 CFR 3830. A
PRINCIPLE PURPOSE: This information is to be used to verify that the owner(s) (claimants) of a mining claim has complied with 30 U.S.C. 28f and is entitled to perform assessment work in lieu of paying the maintenance fee for the mining claims listed on this form.	benefit.  BLM would like you to know that y Federal agency-sponsored informat: OMB control number.	ion collection unless if displ	lays a currently valid
ROUTINE USE: (1) Adjudication of the claimant(s) certification of waiver from paying the maintenance fee otherwise required by 30 U.S.C. 28f. (2) Disclosure may be made to appropriate Federal agencies when location is made within the agency's geographic area of responsibility. (3) Information from the record and/or the record will be transferred to the appropriate Federal, State, or local agency, or a member of the public in response to a specific request for pertinent information.  (4) Information may also be provided to the Department of Justice or in a proceeding before a court or adjudicative body; or to Federal, State, local or foreign agencies when needed for enforcement of civil or criminal codes or applicable regulations concerning title rights upon the public land.	Public reporting burden for this f hours) per response, including maintaining data, and completing regarding this burden estimate, of Department of the Interior, Bures Information Collection Clearance C St., N.W., Washington, D.C. 20240.	time to review instructing and reviewing the form or any other aspect of this au of Land Management, officer (WO-630), Mail Storm of the following the follo	ons, gathering and Direct comments s form, to the U.S.
EFFECT OF NOT PROVIDING INFORMATION: Disclosure of this information is required by 30 U.S.C. 28f and 43 CFR Part 3830 for those qualified claimants wishing to take the small miner waiver allowed. Failure to supply the information required in this form to support the claimants certification of waiver from payment of the otherwise required maintenance fees will result in the waiver being disallowed and the mining claims subject to forfeiture by BLM under 30 U.S.C. 28i.		X. ARIZON	ECEIVED

#### **Order Detail**

Close

Transaction ID4036299

Order TypeA

Order StatusP

**Customer ID** 

Middle Initial

Order Date08/08/2017

Login ID2450

First NamePHILIP

Logintcoladon

Last NameWHITEHEAD

Reference Transaction

Last Updated By2450

Last Update Usertcoladon

Last Update Date8/8/17 12:34

Receive Date08/08/2017 Receipt ID3926754

Address1PO BOX 13

Address2

CityKIRKLAND StateAZ Zip -

CountryUS

Phone 928-379-0039

Company

Assignor ID

First Name

Middle Initial

Last Name

Company

AR flag

**Historical Order Number** 

#### **Order Items**

	OITranID	XferOl	OrderID	Login	OI-Date	Туре	Qty	UnitPrice	Total	BillNumber	BillLine	BIID	CostCtr	
ſ	18286286		4036299	tcoladon	08/08/2017	C	1.00	0.00	20.00				LLAZ920000	LL
	28324325	8286286	4036299	LR2KMCII	08/22/2017	Т	0.50	0.00	-10.00				LLAZ920000	LL
-	38324326	8324325	4036299	LR2KMCII	08/22/2017	Τ	1.00	10.00	10.00				LLAZ950000	LL

# Mass Add/Delete/Update Action Data

Starti		nber Ending Serial Numb
	406308	406308
		Action Data:
	Action Code:	247 Lookup
Ac	ction Remark:	2018 WVR CORRECTIC Action 484 Amounts: \$ \$
	Action Date:	08/07/2017
	Receipt Nr:	
	Add	Delete Close
[AMC	406308] - [] - 24	47 - 2018 WVR CORRECTIO
====		
Total	Amount Proces	ssed: \$0.00
Total	Amount Proces	Update Action Data:
Total	Action Code	Update Action Data:
		Update Action Data: Lookup
	Action Code	Update Action Data:  Lookup
	Action Code	Update Action Data: Lookup :

# UNHED STATES DEPARTMENT OF THE INTER-UR BUREAU OF LAND MANAGEMENT

# MC NATIONWIDE CLAIMANT LISTING September 06, 2017

	AZ	National
Cust	CLAIMAN	Total
WHITEHEAD PHILIP		
PO BOX 13		
KIRKLAND, AZ 86332-0013	1	1

When Recorded Return Document to:  Hhilip Whitehead  Box 13  Kirkland, Az. 86332	2017-0039821 08/04/2017 12: Leslie M. Hoff OFFICIAL RECOR PHILIP WHITEHEAD	man DS OF YAVAP	AI COUNTY	H-17KA	
Check here is this is a change of address.  Telephone:  E-mail address:			Am	104	0630
1. State of Arizona, County of	RK ss:	BLM Date		2017	2

State AZ Zip 34332 being duly sworn, depose and say that I am a citizen of the United States more than eighteen years of age, and that all of the facts set forth in this affidavit, subject to the provisions and penalties of 18 U.S.C. 1001 pertaining to the filing of false, fictitious, or fraudulent statements with the United States, are true and correct according to the best of my knowledge, information and belief.

4. Owner's name and address (If not shown in Items 1-3 above).

5. That I am personally acquainted with the mining claim(s). The work and improvements were made by and at the expense of the owner(s) of said claim(s). Said contiguous group of claims, listed on this document, are situated in the

Walnut Grove (optional) Mining District;

Line No.	AMC NUMBER	CLAIM/SITE NAME	COUNTY RECORDER DATA (If available)	TWP	RNG	SEC
1	406308	UNCLE John		1/2	4 W	23-24
2						
3						
4						
5						
6						

\* Maintenance fee walker Atlached

Form: MCF108 Revised June 2005

Page 1 of 2



•							
			•	BLM			
				Date Stamp		<b>2011</b>	93 -€
						AUS	
						× -	- C - T
<del></del>							
7	,					<u> </u>	
8					<del></del>	0 2	-
9							ļ ·
				· · · · · · · · · · · · · · · · · · ·			
10		ates starting at 12 o'cloc at least \$ /00					
7. That to Sun	the following posterior the work and in Ame	upon one or more of a coclaims for the benefit of ersons were employed to experience of experience ex	all, not including to perform the work were:  Prokut	k and improvements  Thush left	described he	ly or partly outs	ide of
Notary P	ublic W	engly & Sm	Att			AMANDA L. S Notary Public - State YAVAPAI COU My Commission E	of Arizona NTY Expires
Bureau o	of Land Manag State Office	7	No. of (Check No. Receipt	No.: 3/51 II	x\$5 =	May 1, 202	

Form: MCF108 Revised June 2005

Page 2 of 2

This form is available from the Arizona Department of Mines & Mineral Resources and may be reproduced.

### **United States Department of the Interior Bureau of Land Management**

Receipt

DIV OF LANDS, MINRLS & ENERGY ONE N CENTRAL AVE PHOENIX, AZ 85004 -4427

Phone: 602-417-9200

No:

3926754

**Transaction #: 4036299** 

Date of Transaction: 08/08/2017

**CUSTOMER:** 

PHILIP C WHITEHEAD

PO BOX 13

KIRKLAND,AZ 86332-0013 US

LINE #	QTY	DESCRIPTION	REMARKS	UNIT PRICE	TOTAL
1	1.00	LOCATABLE MINERALS / MINING CLAIMS- NOT NEW-UNADJUD,ONE AUTH NO. ONLY / MINING CLAIM MONEY RECEIVED CASES: AMC406308/\$20.00	POL 2017/1 WAV	- n/a -	20.00
			TOTA	AL:	\$20.00

		PAYMENT INFORMATION		
1	AMOUNT:	20.00	POSTMARKED:	08/05/2017
	TYPE:	CHECK	RECEIVED:	08/07/2017
	CHECK NO:	3157		
		WHITEHEAD, PHILIP C PO BOX 13 KIRKLAND AZ 86332-0013 US		

REMARKS	

This receipt was generated by the automated BLM Collections and Billing System and is a paper representation of a portion of the official electronic record contained therein.

\* now waiver sort

10/5/2017 REFUND FOR \$10 PROCESSED ON AMC 406308 FOR OVERPAYMENT 379 ENTERED. La

Authorized Date 10/05/2017
Instructions to Accounts AZ BLM REFUND \$10, TO PHILIP C WHITEHEAD, FOR OVERPAYMENT OF FEES, ON AMC406308, RECEIPT #3926754. RM
Login ID 6222
Entry Date 10/05/2017
Total Amount \$10.00

#### CORRECTED WAIVER- 2018

Form 3830-2 (January 2017)

#### DEPARTMENT OF THE INTERIOR BUREAU OF LAND MANAGEMENT

#### MAINTENANCE FEE WAIVER CERTIFICATION



FORM APPROVED OMB NO. 1004-0114 Expires: January 31, 2020

Amc 406308

DI M DECODDATION CEDIAL MUMBED

#### SEE INSTRUCTIONS ON PAGE 2

- This small miner waiver is filed for the assessment year beginning on September 1, 2017 and ending on September 1, 2018
- 2. The undersigned and all related parties owned ten or fewer mining claims, mill, or tunnel sites located and maintained on Federal lands in the United States of America on September 1, 2017.
- 3. The undersigned have performed the assessment work required by law for each mining claim listed prior to filing this waiver and understand that by filing this form, the undersigned must file an affidavit of assessment work with the Bureau of Land Management (BLM) by the December 30th following the filing of this waiver.
- 4. The undersigned understand that if the assessment work obligation has not yet come due under 30 U.S.C. 28 (for those claims in their first assessment year only), a notice of intent to hold reciting this condition must be recorded by the December 30th following the filing of this waiver.
- 5. The undersigned understand that mill and tunnel sites may also be listed on this waiver and be waived from payment of the maintenance fee, and that a notice of intent to hold for these sites is required to be filed with the BLM by the December 30th following the filing of this waiver.
- 6. The undersigned understand and acknowledge that pursuant to 43 U.S.C. 1212 and 18 U.S.C. 1001, the filing or recording of a false, fictitious, or fraudulent document with the BLM may result in a fine of up to \$250,000, a prison term not to exceed five years, or both.
- 7. The mining claims, mill or tunnel sites for which this waiver from payment of the maintenance fees is requested are:

CLAIM OR SITE NAME

CEATIVI OR SITE WAVIE	DLW RECO	WAITON SERIA	AL NOMBER
1. Unale John	AMC 4	106308	3
		7 8	
		-	>
·		E B	THE STATE OF THE S
0.		100	A
0.		2/1/	A
The owner(s) (claimants) of the above mining claims and sites are:		12//	/90
$\sim$ 1 // / /	1 1/1 . [1]		70
thilip Waitenend	A GA ST	TVEST	A C
(Owner's Name - Please Print)	(Owner's	Signature)	21
PO BOX 13	KIVKYANd	AZ	86332
(Owner's Mailing Address)	(City)	(State)	(Zip Code)
(Owner's Name - Please Print)		Signature)	
(Oumar's Mailing Address)	1100 1100 1000	(5+-+-)	(7:- C-1-)
(Owner's Mailing Address)	Ac ((Oity)	(State)	(Zip Code)
	Aczyn Removed		
(Owner's Name - Please Print)	0	Signature)	
(Owner's Mailing Address)	(City)	(State)	(Zip Code)
(Owner's Name - Please Print)	(Owner's	Signature)	
(Owner's Mailing Address)	(City)	(State)	(Zip Code)

1/28

(Owner's Name - Please Print)	(Own	ner's Signature)	
(Owner's Mailing Address)	(City)	(State)	(Zip Code
(Owner's Name - Please Print)	(Own	ner's Signature)	
(Owner's Mailing Address)	(City)	(State)	(Zip Code
(Owner's Name - Please Print)	(Ow	ner's Signature)	
(Owner's Mailing Address)	(City)	(State)	(Zip Code
(Owner's Name - Please Print)	(Ow	ner's Signature)	
(Owner's Mailing Address)	(City)	(State)	(Zip Code

#### INSTRUCTIONS


- 1. This certification is made under the provisions of 43 U.S.C. § 1744 and 30 U.S.C. §28-28k and the regulations thereunder (43 CFR Part 3830).
- 2. The claimant(s) must fill in the dates in paragraph 1 for the beginning and ending of the assessment year for which this waiver is sought.
- 3. The claimant(s) must fill in the date in paragraph 2 for the beginning of the assessment year for which this waiver is sought.
- 4. All claim and site names and BLM serial numbers must be listed for the mining claims, mill sites, and tunnel sites for which the waiver is sought.
- 5. All owners of the mining claims, mill sites, and tunnel sites and their addresses must be given.


false, fictitious or fraudulent statements or representations as to any matter within its jurisdiction.

- 6. This waiver form must be signed by all the claimants or their designated agent, in original form. If an agent is designated, a notarized designation of agent, signed by all of the claimants with proper address given, must be submitted with this waiver.
- 7. This form must be filed no later than September 1st for the upcoming assessment year in the BLM State Office where the mining claims or sites are recorded, or the waiver cannot be granted by the BLM. (Example: To obtain a waiver for the assessment year 2012, which begins on September 1, 2011, you must qualify for and file for a waiver no later than September 1, 2011, in the proper BLM State Office.)
- 8. For all mining claims which require assessment work, you must record an affidavit of labor on or before the December 30th immediately following the filing of this waiver. For all other mining claims or sites waived, you must record a notice of intent to hold on or before the December 30th immediately following the filing of this waiver.
- 9. Mill and tunnel sites may also be listed on this waiver and be waived from payment of the maintenance fee. A notice of intent to hold for these sites is required to be filed by the December 30th following the filing of this waiver.



FOR OFFICIAL USE ONLY



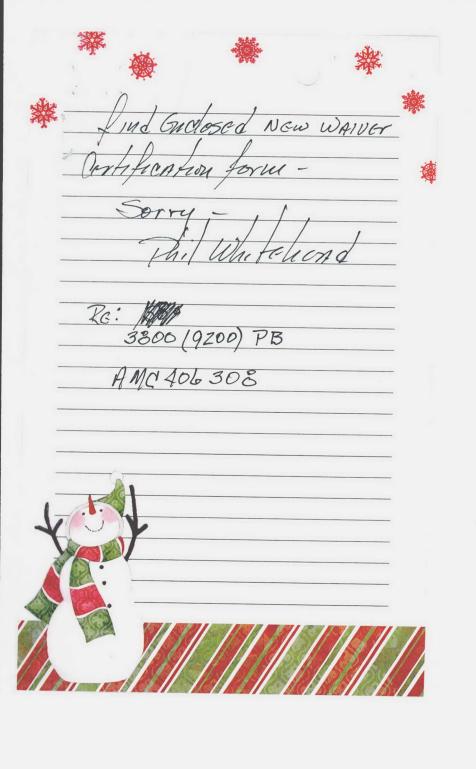



BLM AZ CEIVED TO OT OT PHOENIX, ARIZONA

B.L. M.
One North Centur | Ave - Suite 800
Thognix AZ 85004-4427

Attn Pauling Brown

85004-442700







Mr. Philip C. Whitehead PO Box 13 Kirkland, AZ 86332-0013

PHOEMS, AZ 853

17 OCT-2017 FM4 L



BLM AZ CEIVED UF 07

B.L. M.
One North Centur | Ave - Suite 800
Thognix AZ 85004-4427

Atta Pauline Brown

85004-442700

## ■DEPARTMENT OF THE INTERION SUREAU OF LAND MANAGEME MINING CLAIMS

(LIVE) Serial Register Page

01 05-10-1872;017STAT0091;30USC26,28,34

Case Type 384101: LODE CLAIM

Run Date/Time: 10/19/2017 04:46 PM

Claim Name: UNCLE JOHN

Commodity:

Name & Address

**Case Disposition: ACTIVE** 

Required Maintenance Fee: \$155.00

Total Acres 20.660

Serial Number AMC406308 Lead File Number AMC406308

Page 1 of 1

Int Rel

Int

WHITEHEAD PHILIP PO BOX 13 KIRKLAND, AZ 86332-0013 CLAIMANT

Mer Twp Rng Sec Quadrant District/Field Office County

14 0110N 0040W 023 SE HASSAYAMDA FO YAVADAT

Wer IMD	Rig Sec	Quadrant	District/Freid Office		Juiley
	0040W 023 0040W 026	SE HASSAYA NE,NW HASSAYA		YAVAPAI YAVAPAI	
Act Date	Code	Action	Action Remarks		Receipt Number
01/24/2011	403	LOCATION DATE			
03/07/2011	395	RECORDATION NOTICE RECD	1		2305341
08/07/2017	483	SMALL MINER CERT FILED	2018		
08/07/2017	480	EVID OF ASSMT FILED	2017		3926754
07/05/2016	483	SMALL MINER CERT FILED	2017		
07/05/2016	480	EVID OF ASSMT FILED	2016		3600008
08/10/2015	483	SMALL MINER CERT FILED	2016		
08/10/2015	480	EVID OF ASSMT FILED	2015		3364065
09/02/2014	483	SMALL MINER CERT FILED	2015		
08/18/2014	480	EVID OF ASSMT FILED	2014		3105532
08/18/2014	481	NOTICE OF INTENT TO HOLD	2014	•	3105532
07/12/2013	483	SMALL MINER CERT FILED	2014		
07/12/2013	480	EVID OF ASSMT FILED	2013		2831769
06/25/2012	483	SMALL MINER CERT FILED	2013		
06/25/2012	480	EVID OF ASSMT FILED	2012		2596887
08/15/2011	483	SMALL MINER CERT FILED	2012		
08/15/2011	480	EVID OF ASSMT FILED	2011		2404590
03/07/2011	484	LOCATION YEAR / MAINTENANCE	2011		2305341
10/19/2017.	. 113	ADDITIONAL INFO RECEIVED	2018WAIVER CORRECTION		
10/11/2017	393	DECISION/NOTICE ISSUED	WAIVER CORRECTION REQ		•
10/05/2017	379	REFUND AUTHORIZED	\$10;OVERPAYMENT		3926754
09/08/2016	379	REFUND AUTHORIZED	\$10; OVERPAYMENT		3600008
09/16/2015	379	REFUND AUTHORIZED	\$10; OVERPAYMENT		3364065
07/12/2013	488	ASSMT DOC RECEIVED	481;2013		2831769
06/25/2012	488	ASSMT DOC RECEIVED	481;2012		2596887
06/06/2011	669	LAND STATUS CHECKED			
03/07/2011	501	ACCT ADV IN LEAD FILE	AMC406308;		
02/25/2011	404	COUNTY RECORDATION	0;4790;572		
			•		

Line Nr Remarks

0001 2018 WAIVER ON EXPIRED FORM-CORRECTION REQ

Parent 10/5/17

Parent 10/5/17

12 10/11/17

OCT 1 1 2017

In Reply Refer To: 3800 (9200) PB AMC406308

CERTIFIED MAIL - RETURN RECEIPT REQUESTED NO. 7017 0660 0000 3024 0747

#### NOTICE

PHILIP WHITEHEAD PO BOX 13 KIRKLAND, AZ 86332-0013

UNCLE JOHN AMC406308

#### Maintenance Fee Waiver Held for Rejection

This office received the Maintenance Fee Waiver Certification (waiver) for the above listed mining claim(s). The waiver is not properly completed and does not meet the annual filing requirements.

In accordance with 43 Code of Federal Regulations (CFR) 3835.10, the name, address, and original signatures of all owners of the mining claim must be included on the waiver form. Please correct the discrepancy as noted below:

The waiver was filed on an expired form, you must provide the waiver information on the enclosed current form.

In order to correct the defect in the waiver, per 43 CFR 3835.93, you must provide this office with the requested information within 60 days of your receipt of this notice. If you are unable to provide this information, you have the option of paying the annual maintenance fee of \$155 per claim (\$155 per 20 acres for placer claims larger than 20 acres). If we do not receive the requested corrections or the maintenance fees within the 60 day time frame, the claim(s) will be declared forfeited and closed.

10/12/19

2 h 2 0	omes  r deliv  fied Mati  Service  eturn Releturn Reletur	SENDEH: COMPLETE THIS SECTION  Complete items 1, 2, and 3.  Print your name and address on the reverse so that we can return the card to you.  Attach this card to the back of the mailpiece, or on the front if space permits.  Article Addressed to: PHILIP WHITEHEAD PO BOX 13 KIRKLAND AZ 86332-0013	A. Signature  X  B. Begeived by (Printed Name)  D. Is delivery address different fro If YES, enter delivery address	Agent Addressee C. Date of Delivery Color 2011 mitem 1? Yes
Posta \$ Total \$ Sent Total City, 6	PI PO K 81_9	920/PB/AMC406308  9590 9402 1932 6123 9423 45  2. Article Number ( <i>Transfer from service label</i> )  7017 0660 0000 3024 0747  PS Form 3811, July 2015 PSN 7530-02-000-9053	00)	□ Priority Mail Express® □ Registered Mail™ □ Registered Mail Restricted Delivery □ Return Receipt for Merchandise □ Signature Confirmation™ □ Signature Confirmation Restricted Delivery

Call from Philip Whitehead - wanted claimfreedien of the Latter has
gressined, lets will submit bu consisted Women woring the Current forms

Enclosure(s)

Lucas Lucero Deputy State Director Lands, Minerals and Energy Division

Jung fund

Please include your AMC serial number on all correspondence. If additional information is required, please contact Pauline Brown at 602-417-9360.



### United States Department of the Interior

## BUREAU OF LAND MANAGEMENT Arizona State Office One North Central Avenue, Suite 800

One North Central Avenue, Suite 800 Phoenix, Arizona 85004-4427 www.blm.gov/az/

OCT 1 1 2017





In Reply Refer To: 3800 (9200) PB AMC406308

CERTIFIED MAIL - RETURN RECEIPT REQUESTED NO. 7017 0660 0000 3024 0747

#### NOTICE

PHILIP WHITEHEAD PO BOX 13 KIRKLAND, AZ 86332-0013

UNCLE JOHN AMC406308

#### Maintenance Fee Waiver Held for Rejection

This office received the Maintenance Fee Waiver Certification (waiver) for the above listed mining claim(s). The waiver is not properly completed and does not meet the annual filing requirements.

In accordance with 43 Code of Federal Regulations (CFR) 3835.10, the name, address, and original signatures of all owners of the mining claim must be included on the waiver form. Please correct the discrepancy as noted below:

The waiver was filed on an expired form, you must provide the waiver information on the enclosed current form.

In order to correct the defect in the waiver, per 43 CFR 3835.93, you must provide this office with the requested information within 60 days of your receipt of this notice. If you are unable to provide this information, you have the option of paying the annual maintenance fee of \$155 per claim (\$155 per 20 acres for placer claims larger than 20 acres). If we do not receive the requested corrections or the maintenance fees within the 60 day time frame, the claim(s) will be declared forfeited and closed.

Please include your AMC serial number on all correspondence. If additional information is required, please contact Pauline Brown at 602-417-9360.

Lucas Lucero

Deputy State Director

Lands, Minerals and Energy Division

Enclosure(s)

MAIL TO: Philip While Ad Box 13 Kirkland, AZ 84332

Form 3830-2 (March 2007) UNITED STATES DEPARTMENT OF THE INTERIOR BUREAU OF LAND MANAGEMENT

FORM APPROVED OMB NO. 1004-0114 Expires: February 28, 2010

308

#### MAINTENANCE FEE WAIVER CERTIFICATION

#### SEE INSTRUCTIONS ON REVERSE

1. This small miner waiver is filed for the assessment year beginning at noon on September 1, 2017 and ending at noon on September 1, 2018

2. The undersigned and all related parties owned ten or fewer mining claims, mill, or tunnel sites located and maintained on Federal lands in the United States of America on September 1, 2017

- 3. The undersigned have performed the assessment work required by law for each mining claim listed prior to filing this waiver and understand that by filing this form; an affidavit of assessment work must be recorded by the December 30th following the filing of this waiver.
- 4. The undersigned understand that if the assessment work obligation has not yet come due under 30 U.S.C. 28 (for those claims in their first assessment year only); a notice of intent to hold reciting this condition must be recorded by the December 30th following the filing of this waiver.
- 5. The undersigned understand that mill and tunnel sites may also be listed upon this waiver and be waived from payment of the maintenance fee; and that a notice of intent to hold for these sites is required to be recorded by the December 30th immediately following the filing of this waiver.
- 6. The undersigned understand and acknowledge that pursuant to 43 U.S.C. 1212 and 18 U.S.C. 1001; the filing or recording of a false, fictitious, or fraudulent document with the Bureau of Land Management may result in a fine of up to \$250,000, a prison term not to exceed five years, or both.
- 7. The mining claims, mill or tunnel sites for which this waiver from payment of the maintenance fees is requested are:

	CLAIM OR SI	TE NAME	BLM RECORDATION SERIAL NUMBER
1. Uncle.	lohn		VAMC 406303
2.			
3.			
4.			
5.			20
6.			
7.			<b>8 6</b> 48
8.			
9.			
10.			
Box 13	e above/mining claims  CHCHC  Name - Please Print)		Manufacture)
KIVK/AUd (City)	(State)	<u> 3633 Z</u> (Zip Code)	
		(	
(Owner's	Name - Please Print)	)	(Owner's Signature)
(Str	eet or P.O. Box)		
(City)	(State)	(Zip Code)	·
(Owner's	Name - Please Print)		ENTERED SEP 0 6 2017
(Stre	eet or P.O. Box)	** ** *********************************	ENTERED SEP 0 6 2017 From
(City)	(State)	(Zip Code)	(3) Eq.
(Continued on page 2)			

Iw cherk

(Owner's Name - Please Print)	(Owne	(Owner's Signature)		
(Street or P.O. Box)	(City)	(State)	(Zip Code)	
(Owner's Name - Please Print)	(Owne	er's Signature)		
(Street or P.O. Box)	(City)	(State)	(Zip Code)	
(Owner's Name - Please Print)	(Own	er's Signature)		
(Street or P.O. Box)	(City)	(State)	(Zip Code)	
(Owner's Name - Please Print)	(Own	er's Signature)		
(Street or P.O. Box)	(City)	(State)	(Zip Code)	

- This certification is made under the provisions of § 1744 of Title 43 and § 28-28k of Title 30 of the United States Code; and the regulations thereunder (43 CFR Part 3830).
- The claimant(s) must fill in the dates in paragraph 1 for the beginning and ending of the assessment year for which this waiver is sought.
- 3. The claimant(s) must fill in the date in paragraph 2 for the beginning of the assessment year for which this waiver is sought.
- All claim and site names and Bureau of Land Management (BLM) serial numbers must be listed for the mining claims, mill sites, and tunnel sites for which the waiver is sought.
- All owners of the mining claims, mill sites, and tunnel sites and their addresses must be given.
- 6. This waiver form must be signed by all the claimants or their designated agent, in original form. If an agent is designated, a notarized designation of agent, signed by all of the claimants with proper address given, must be submitted with this waiver.
- 7. This form must be filed no later than September 1st for the upcoming assessment year in the BLM State Office where the mining claims or sites are recorded, or the waiver cannot be granted by the BLM. (Example: to obtain a waiver for the assessment year 2000, which begins at noon on September 1, 1999, you must qualify for and file for a waiver no later than September 1, 1999, in the proper BLM State Office).
- 8. For all mining claims which require assessment work, you must record an affidavit of labor on or before the December 30th immediately following the filing of this waiver. For all other mining claims or sites waived, you must record a notice of intent to hold on or before the December 30th immediately following the filing of this waiver.
- Mill and tunnel sites may also be listed upon this waiver and be waived from
  payment of the maintenance fee. A notice of intent to hold for these sites is
  required to be filed by the December 30th following the filing of this waiver.

#### NOTICE/BURDEN HOURS STATEMENT

The Privacy Act of 1974, as amended, and the regulation in 43 CFR 2.48(d) provide that you be furnished the following information in connection with the information required by this certification of waiver from rental fees.

**AUTHORITY:** 30 U.S.C. 28-28k; 43 U.S.C. 1201, 1457, 1740, and 1744; and 43 CFR 3830.

PRINCIPLE PURPOSE: This information is to be used to verify that the owner(s) (claimants) of a mining claim has complied with 30 U.S.C. 28f and is entitled to perform assessment work in lieu of paying the maintenance fee for the mining claims listed on this form.

ROUTINE USE: (1) Adjustication of the claimant(s) certification of waiver from paying the maintenance fee otherwise required by 30 U.S.C. 28f. (2) Disclosure may be made to appropriate Federal agencies when location is made within the agency's geographic area of responsibility. (3) Information from the record and/or the record will be transferred to the appropriate Federal, State, or local agency or member of the public in response to a specific request for pertinent information. (4) Information may also be provided to the Department of Justice or in a proceeding before a court or adjudicative body; or to Federal, State, local or foreign agencies when needed for enforcement of civil or criminal codes or applicable regulations concerning title rights upon the public land.

EFFECT OF NOT PROVIDING INFORMATION: Disclosure of this information is required by 30 U.S.C. 28f and 43 CFR Part 3830 for those qualified claimants wishing to take the small miner waiver allowed. Failure to supply the information required in this form to support the claimants certification of waiver from payment of the otherwise required maintenance fees will result in the waiver being disallowed and the mining claims subject to forfeiture by BLM under 30 U.S.C. 28i.

The Paperwork Reduction Act of 1995 requires us to inform you that:

This information is being collected to allow the BLM to determine if you qualify for a waiver from the payment of \$100 per mining claim or site maintenance fee established in 30 U.S.C. 28f and the implementing regulations at 43 CFR 3830. A response to this request is required in accordance with the statute to obtain your benefit.

BLM would like you to know that you do not have to respond to this, or any other, Federal agency-sponsored information collection unless it displays a currently valid OMB control number.

Public reporting burden for this form is estimated to average 20 minutes (.33 hours) per response, including time to review instructions, gathering and maintaining data, and completing and reviewing the form. Direct comments regarding this burden estimate, or any other aspect of this form, to the U.S. Department of the Interior, Bureau of Land Management, (1004-0114) Bureau Information Collection Clearance Officer (WO-630), Mail Stop 401 LS, 1849 C St, N.W., Washington, D.C. 20240.

	<u> </u>		- 4	
FOR OFFICIAL	USE OI	VLYES	:-	
	. }< >>	, 		
	Z	U	THE STATE OF THE S	
		بب		
	المستقد المستقد	0,	<u> </u>	

When	Recorded Re	eturn Dogument to:	2016-0031920 07/01/2016 11:1 Leslie M. Hoffm OFFICIAL RECORD PHILIP WHITEHEAD	an	Pa		1 of 2 15.00
7	Philip U Box 13 Kirkla	Duitebend nd. AZ 86332		###X**   ##*\#L_##*\#L###.	15,64.07		
		his is a change of address.					
AFFIDA	AVIT OF PER	FORMANCE OF ANNUAL	WORK				
1. State 2. I (Na	e of Arizona, C	1-15/11		BLM	-u	21	
	de at (Address	Philip White	1	Date Stamp	301	11b JU	
	Box	13			<u> </u>	- S	ECE!
ity	KIrk/	and County 4	AVAPAI		ARIT	U	NED NED
That I pense	001 pertaining according to the r's name and a	being duly sworn, d., and that all of the facts set to the filing of false, fictition e best of my knowledge, infoaddress (If not shown in Item acquainted with the mining s) of said claim(s). Said cont (optional) Mining District;	claim(s). The work and impiguous group of claims, liste	with the Unite	re mad	le by are si	alties of 18 e true and
No.	NUMBER	CLAIM/SITE NAME	COUNTY RECORDER DATA (If available)	TWP	RN	1G	SEC
1	406300	Uncle John		// N	4	W	23,24
2		1					
3	1						
	***						
5							

Form: MCF108 Revised June 2005 Page 1 of 2 RAM

			BLM Date Stamp		PHOEMIX, ANIZ	RECEIV
7					0H 1.	
8					-	
9						
10						
7. That  8. That  9. Date	the following potential the work and in the wo	upon one or more of a contiguor claims for the benefit of all, not persons were employed to perform mprovements performed were signature:	m the work and improvement of	vork.	d herein:	Λ
By:	Phili	f White he	4d —			
Notary F	mmission Expire	es <u>Q-76</u>	18	BRO Notary YA	OFFICIAL SEA OKE M. SHA Public - State of VAPAL COLL	AFFER Arizona
Arizona	of Land Mana State Office blm.gov	gement	No. of Claims: Check No.: 29 Receipt No.: For BLM Use Only	38 Init.	HWC	71 Y 1 <del>20, 2018 1</del>

Form: MCF108 Revised June 2005

Page 2 of 2

When Recorded, MAIL TO:

Philip Whitehery of

Box 13

Kirk And, AZ 86332

2016-0031921 MISC 406308
07/01/2016 11:1 PAGE: 1 of 3

DESCRIPTION OF YAVAPAI COUNTY \$10.00

WAIVER

BLM A SECTIVED COLORS



OT JUL 2016 FM 41

SLM AZ STATE OFFICE 2016 JUL -5 PM 3: 28 PHOENIX, ARIZONA B.L.M.

One N Central Ave

Phoenix, AZ 85004-2203

Gentlemen: PloaseRecord Proof of labor & WAVIER for 2016 & 2017 find Guclosod 20 thanks - I have whitchord

### **United States Department of the Interior Bureau of Land Management**

Receipt

DIV OF LANDS, MINRLS & ENERGY ONE N CENTRAL AVE PHOENIX, AZ 85004 -4427 Phone: 602-417-9200

No:

3600008

Transaction #: 3703352

**Date of Transaction:** 07/06/2016

**CUSTOMER:** 

PHILIP C WHITEHEAD

PO BOX 13

KIRKLAND,AZ 86332-0013 US

LINE #	QTY	DESCRIPTION	REMARKS	UNIT PRICE	TOTAL
1	1.00	LOCATABLE MINERALS / MINING CLAIMS- NOT NEW-UNADJUD,ONE AUTH NO. ONLY / MINING CLAIM MONEY RECEIVED CASES: AMC406308/\$20.00	POL 2016/1 WAV	- n/a -	20.00
			TOT	. <del>.</del> .	000.00

TOTAL: \$20.00

PAYMENT INFORMATION						
1	AMOUNT:	20.00	POSTMARKED:	07/01/2016		
	TYPE:	CHECK	RECEIVED:	07/05/2016		
	CHECK NO:	2938				
		WHITEHEAD, PHILIP C PO BOX 13 KIRKLAND AZ 86332-0013 US				

REMARKS	

This receipt was generated by the automated BLM Collections and Billing System and is a paper representation of a portion of the official electronic record contained therein.

REFUND BIONS Authorized Date 09/08/2016

AZ BLM REFUND TO PHILIP WHITEHEAD \$10.00 FOR OVERPAYMENT ON AMC406308 RECEIPT #3600008. IO

Login ID7196 Entry Date09/08/2016 Total Amount\$10.00

#### ITED STATES DEPARTMENT OF THE INTERIOR BUREAU OF LAND MANAGEMENT



## 406308

FORM APPROVED OMB NO. 1004-0114 Expires: October 31, 2016

DI M DECORD : The

### MAINTENANCE FEE WAIVER CERTIFICATION

#### SEE INSTRUCTIONS ON PAGE 2

This small miner waiver is filed for the assessment year beginning on September 1, 20/4 and ending on September 1,

The undersigned and all related parties owned ten or fewer mining claims, mill, or tunnel sites located and maintained on Federal lands in the United States of America on September 1, 2016

3. The undersigned have performed the assessment work required by law for each mining claim listed prior to filing this waiver and understand that by filing this form, the undersigned must file an affidavit of assessment work with the Bureau of Land Management (BLM) by the December 30th following the filing of this waiver.

The undersigned understand that if the assessment work obligation has not yet come due under 30 U.S.C. 28 (for those claims in their first assessment year only), a notice of intent to hold reciting this condition must be recorded by the December 30th following the filing of this waiver.

The undersigned understand that mill and tunnel sites may also be listed on this waiver and be waived from payment of the maintenance fee, and that a notice of intent to hold for these sites is required to be filed with the BLM by the December 30th following the filing of this waiver.

The undersigned understand and acknowledge that pursuant to 43 U.S.C. 1212 and 18 U.S.C. 1001, the filing or recording of a false, fictitious, or fraudulent document with the BLM may result in a fine of up to \$250,000, a prison term not to exceed five years, or both.

7. The mining claims, mill or tunnel sites for which this waiver from payment of the maintenance fees is requested are:

CLAIM OR SITE NAME

		DEM RECORDATION SERIAL NUMBER		
1. Uncle John 2.	/ AMa	406308	5	
3.				
4.				
5.			22	
6.			3	
7.		Z	420	
3.		× 1	TACE TO THE TACE T	
).		177		
10.		7		
		2/11	7	
The owner(s) (claimants) of the above mining claims and sites are:  Philip Whitehead  (Owner's Name - Please Print)  Box 13  (Owner's Mailing Address)	KINKLANC	pr's Signature)	84332	
	(City)	(State)	(Zip Code)	
(Owner's Name - Please Print)	(Owne	r's Signature)		
(Ourse's Moiling Add				
(Owner's Mailing Address)	(City)			
(Owier's Mailing Address)	(City)	(State)	(Zip Code)	
(Owner's Name - Please Print)		(State)	(Zip Code)	
			(Zip Code)	
(Owner's Name - Please Print)  (Owner's Mailing Address)	(Owner	's Signature)		
(Owner's Name - Please Print)	(Owner	's Signature)		
(Owner's Name - Please Print)  (Owner's Mailing Address)	(Owner	's Signature) (State)		

Form 3830-2 (October 2013)

# UNITED STATES DEPARTMENT OF THE INTERIOR 201 NOW SHIPLE STATES

## FORM APPROVED OMB NO. 1004-0114 Expires: October 31, 2016

### 406308

#### MAINTENANCE FEE WAIVER CERTIFICATION

#### SEE INSTRUCTIONS ON PAGE 2

1. This small miner waiver is filed for the assessment year beginning on September 1, 2015 and ending on September 1, 2016

2. The undersigned and all related parties owned ten or fewer mining claims, mill, or tunnel sites located and maintained on Federal lands in the United States of America on September 1, 2015.

3. The undersigned have performed the assessment work required by law for each mining claim listed prior to filing this waiver and understand that by filing this form, the undersigned must file an affidavit of assessment work with the Bureau of Land Management (BLM) by the December 30th following the filing of this waiver.

4. The undersigned understand that if the assessment work obligation has not yet come due under 30 U.S.C. 28 (for those claims in their first assessment year only), a notice of intent to hold reciting this condition must be recorded by the December 30th following the filing of this waiver.

5. The undersigned understand that mill and tunnel sites may also be listed on this waiver and be waived from payment of the maintenance fee, and that a notice of intent to hold for these sites is required to be filed with the BLM by the December 30th following the filing of this waiver.

6. The undersigned understand and acknowledge that pursuant to 43 U.S.C. 1212 and 18 U.S.C. 1001, the filing or recording of a false, fictitious, or fraudulent document with the BLM may result in a fine of up to \$250,000, a prison term not to exceed five years, or both.

7. The mining claims, mill or tunnel sites for which this waiver from payment of the maintenance fees is requested are:

CLAIM OR SITE NAM	BLM RECORDATION SERIAL NUMBER			
1. Uncle John		AMC 400	308	
2.		., 4		
3.			20 P1	3
4.			<u>~</u>	3
5.			2 5	REC 7 ST
6.	o - INITA		. ω	30 E
7.	GOES WIT		D D	AK.
8.	DOI MED		7	
9.	11 P Proper		2 ==	
10.	GOES WITH 201 UPDATED UPDATED		D NE	A
			11/	
The owner(s) (claimants) of the above mining claims and sites at	re:	$\gamma / \gamma = 1$	11/1	
	// /	W MO. V.	1//	
MILID WHITEHEAD		4/1000	Vin	
(Owner's Name - Please Print)	/h)	Owner's Signa	AZ	86332
Box 13	MITK	(4UQ, \$		(Zip Code)
(Owner's Mailing Address)		(City)	(State)	(Zip Code)
(Owner's Name - Please Print)		(Owner's Signa	ature)	
(Owner's Mailing Address)	(	City)	(State)	(Zip Code)
(Owner's Name - Please Print)		(Owner's Signa	ature)	
(Owner's Mailing Address)	(	City)	(State)	(Zip Code)
(Ourse's Name Places Bridge	TEREA	(Owner's Signa	otura)	
(Owner's Name - Please Print)	3 203	(Owner 5 Signa	nuic)	
(Owner's Mailing Address)	on January (	City)	(State)	(Zip Code)
(Continued on page 2)	19		(3)	. 1
				i i

Form 3830-2 (March 2007)

#### UNITED STATES DEPARTMENT OF THE INTERIOR BUREAU OF LAND MANAGEMENT

FORM APPROVED OMB NO. 1004-0114 Expires: February 28, 2010

#### MAINTENANCE FEE WAIVER CERTIFICATION

#### SEE INSTRUCTIONS ON REVERSE

1. This small miner waiver is filed for the assessment year beginning at noon on September 1, 2015 and ending at noon on September 1. 2. The undersigned and all related parties owned ten or fewer mining claims, mill, or tunnel sites located and maintained on Federal lands in the United

States of America on September 1, 2015

3. The undersigned have performed the assessment work required by law for each mining claim listed prior to filing this waiver and understand that by filing this form; an affidavit of assessment work must be recorded by the December 30th following the filing of this waiver.

- 4. The undersigned understand that if the assessment work obligation has not yet come due under 30 U.S.C. 28 (for those claims in their first assessment year only); a notice of intent to hold reciting this condition must be recorded by the December 30th following the filing of this waiver.
- 5. The undersigned understand that mill and tunnel sites may also be listed upon this waiver and be waived from payment of the maintenance fee; and that a notice of intent to hold for these sites is required to be recorded by the December 30th immediately following the filing of this waiver.
- 6. The undersigned understand and acknowledge that pursuant to 43 U.S.C. 1212 and 18 U.S.C. 1001; the filing or recording of a false, fictitious, or fraudulent document with the Bureau of Land Management may result in a fine of up to \$250,000, a prison term not to exceed five years, or both.

7. The mining claims, mill or	tunnel sites for which	this waiver from payment o	f the maintenance fees	is requested are	:	
	CLAIM OR SI	TE NAME		BLM RECO	ORDATION SERIAL NUMBER	ER
1. Un	cle Joh	И		AMC	406308	_/
2.						
3.					2015 PHO	
4.					0	
5.						
6.					200	
7.					2 7 mm	
8.					RECEIVED 7 STATE DEFIC	
9.					D N/S	
10.				1		
Kirk/And (City)	(State)	84332 (Zip Code)		(Owner's S	Signature)	
(Str	reet or P.O. Box)					
(City)	(State)	(Zip Code)				
(Owner's	s Name - Please Print)					
(Str	reet or P.O. Box)			92	28379-0039	7
(50				1	suer-	
(City)	(State)	(Zip Code)		Il an.		,
(Continued on page 2)				Put mail	current form w/mote nes rorn	n in
				EXIL	JOES FOICE.	

When Recorded, May TO:

Pholip Wai for a coad

Box 13

Kirlcland, AZ 36332

2015-003725 MISC 08/06/2015 11.U:14 PM Page: 1 of 3 Leslie M. Hoffman OFFICIAL RECORDS OF YAVAPAI COUNTY \$10.00 PHILIP WHITEHEAD

MAINTENMICE FOR WAVIET

2015 AUG 1 0 P 3: 20

PHOENIX, ARIZONA

When Recorded Return Document to:

AMC

NUMBER

406308

CLAIM/SITE NAME

Uncle John

Line

No.

2

3

4

5

6

P	hilip Whitehead
_7	BOX 13
	Kirkland, AI 86332
	Check here is this is a change of address.
Telep	phone:
E-ma	il address:

2015-0037258 ADL 08/06/2015 12:43: Page: 1 of 2 Leslie M. Hoffman OFFICIAL RECORDS OF YAVAPAI COUNTY \$15.00 PHILIP WHITEHEAD

## 

406308

AFFIDAVIT OF PERFORMANCE OF ANNUAL WORK				
1. State of Arizona, County of AVAPAL ss: 2. I (Name) Philip Whitehead 3. Reside at (Address) Box 13	BLM Date Stamp	PHOENIX, AF	2015 AUG 1 O	BLM AZ S TO
City KIRKAND County AUAPAL  State 72 Zip 332 being duly sworn, depose and say that I am eighteen years of age, and that all of the facts set forth in this affidavit, subj U.S.C. 1001 pertaining to the filing of false, fictitious, or fraudulent statemer correct according to the best of my knowledge, information and belief.  4. Owner's name and address (If not shown in Items 1-3 above).	ect to the or	ovicione ar	d none	oltion of 10
5. That I am personally acquainted with the mining claim(s). The work and in expense of the owner(s) of said claim(s). Said contiguous group of claims, I	mprovemen	ts were ma	de by a	and at the tuated in the
NAINUL Grove (optional) Mining District; /AVAPAL	C	ounty, Ariz	ona.	

COUNTY RECORDER

DATA (If available)

Form: MCF108
Revised June 2005
Page 1 of 2
AUG 1 7 2015

TWP

1/N

RNG

4 W

SEC

23,24

				BLM Date Stamp		PHOENIX. ARIZONA	2015 AUG 10 P 3: 21	BOLLES OF WAR	
7									
8									
9									
10									
7. Tha	at the following p	upon one or more of a contiguent of claims for the benefit of all, no persons were employed to persons were employed to person	rform the work and	d improveme		ed here	ein: _<	5e1f	-
9. Dat	ed:	Signature:/	ten MK	De	in				-
SUBS	CRIBED AND S	WORN TO before me, a Nota	ary Public, this	Coll of	day of	0		15_	_
Notary	Public	Mary Evans			Notary Public YAVAP/	ALCOUNT	f Arizone TY	a	
Му Со	mmission Expire	es NIN 14, 2015		1912	My Comm Novemb	ission Exp er 18, 20	pires 15		
Arizon	u of Land Mana a State Office z.blm.gov	gement	No. of Clair Check No.: Receipt No. For BLM Use	3360		= \$ ? 	20.		

Form: MCF108 Revised June 2005



"Freedom is never more than one generation away from extinction. We didn't pass it to our children in the bloodstream. It must be fought for, protected, and handed on for them to do the same."

— Ronald Reagan

Gentlomen:

Ploase Record;

2015 Proof of labor

2016 Intent to hold MISAUGIOP 3:28

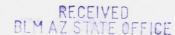
Find Guclosed \$2014

From the desk of

Mr. Philip Whitehead

Mr. Philip C. Whitehead PO Box 13 Kirkland, AZ 86332

PHOENDY AZ 852 CS ALIG 2015 PH S.L.



2015 AUG 10 P 3: 02

one N. Central Ave Phoenix, AZ 35004-2203

Ata Mining Claims

eeccasa; see

### **United States Department of the Interior Bureau of Land Management**

Receipt

LANDS/RECREATION & PLANNING ONE N CENTRAL AVE PHOENIX, AZ 85004 -2203 Phone: 602-417-9200

No:

3364065

**Transaction #:** 3462105

**Date of Transaction:** 08/11/2015

**CUSTOMER:** 

PHILIP C WHITEHEAD

PO BOX 13

KIRKLAND,AZ 86332-0013 US

LINE #	QTY	DESCRIPTION	REMARKS	UNIT PRICE	TOTAL
1	1.00	LOCATABLE MINERALS / MINING CLAIMS-NOT NEW-UNADJUD,ONE AUTH NO. ONLY / MINING CLAIM MONEY RECEIVED CASES: AMC406308/\$10.00	MAINT FEE WAIVER (1) 2016 / POL (1) 2015	- n/a -	10.00
2	1.00	LOCATABLE MINERALS / LOCATABLE MINERALS-SUSPENSE / PENDING ADJUDICATION-ONE WEEK ONLY		10.00	10.00
			TOTA	L:	\$20.00

		PAYMENT INFORMATION		
1	AMOUNT:	20.00	POSTMARKED:	08/05/2015
	TYPE:	CHECK	RECEIVED:	08/10/2015
	CHECK NO:	2805		
		WHITEHEAD, PHILIP C PO BOX 13 KIRKLAND AZ 86332-0013 US		

REMARKS	

This receipt was generated by the automated BLM Collections and Billing System and is a paper representation of a portion of the official electronic record contained therein.



### **United States Department of the Interior Bureau of Land Management**

406308

Receipt

LANDS/RECREATION & PLANNING ONE N CENTRAL AVE PHOENIX, AZ 85004 -2203 Phone: 602-417-9200

No:

3364065

**Transaction #: 3462105** 

Date of Transaction: 08/11/2015

**CUSTOMER:** 

PHILIP C WHITEHEAD

PO BOX 13

KIRKLAND, AZ 86332-0013 US

LINE #	QTY	DESCRIPTION	REMARKS	UNIT PRICE	TOTAL
1	1.00	LOCATABLE MINERALS / MINING CLAIMS-NOT NEW-UNADJUD,ONE AUTH NO. ONLY / MINING CLAIM MONEY RECEIVED CASES: AMC406308/\$10.00	MAINT FEE WAIVER (1) 2016 / POL (1) 2015	- n/a -	10.00
2	1.00	LOCATABLE MINERALS / LOCATABLE MINERALS-SUSPENSE / PENDING ADJUDICATION-ONE WEEK ONLY		10.00	10.00
			TOT	1.	\$20.00

		PAYMENT INFORMATION		
1	AMOUNT:	20.00	POSTMARKED:	08/05/2015
	TYPE:	CHECK	RECEIVED:	08/10/2015
	CHECK NO:	2805		
	NAME:	WHITEHEAD, PHILIP C		
		PO BOX 13 KIRKLAND AZ 86332-0013 US		

REMARKS	

This receipt was generated by the automated BLM Collections and Billing System and is a paper representation of a portion of the official electronic record contained therein.

Authorized Date09/16/2015
Instructions to Accounts OVERPAYMENT ON AMC406308 RECEIPT #3364065. IR

Login ID6771 Entry Date09/16/2015 Total Amount\$10.00 Form 3830-2 (October 2013)

# DEPARTMENT OF THE INTERIOR BUREAU OF LAND MANAGEMENT

#### MAINTENANCE FEE WAIVER CERTIFICATION

Rm

FORM APPROVED OMB NO. 1004-0114 Expires: October 31, 2016

406308

#### SEE INSTRUCTIONS ON PAGE 2

- This small miner waiver is filed for the assessment year beginning on September 1, 2014 and ending on September 1, 2015
   The undersigned and all related parties owned ten or fewer mining claims, mill, or tunnel sites located and maintained on Federal lands in the United States
- 3. The undersigned have performed the assessment work required by law for each mining claim listed prior to filing this waiver and understand that by filing this form, the undersigned must file an affidavit of assessment work with the Bureau of Land Management (BLM) by the December 30th following the filing of this waiver.
- 4. The undersigned understand that if the assessment work obligation has not yet come due under 30 U.S.C. 28 (for those claims in their first assessment year only), a notice of intent to hold reciting this condition must be recorded by the December 30th following the filing of this waiver.
- 5. The undersigned understand that mill and tunnel sites may also be listed on this waiver and be waived from payment of the maintenance fee, and that a notice of the undersigned understand and calcapitate that the BLM by the December 30th following the filing of this waiver.
- 6. The undersigned understand and acknowledge that pursuant to 43 U.S.C. 1212 and 18 U.S.C. 1001, the filing or recording of a false, fictitious, or fraudulent document with the BLM may result in a fine of up to \$250,000, a prison term not to exceed five years, or both.
- 7. The mining claims, mill or tunnel sites for which this waiver from payment of the maintenance fees is requested are:

CLAIM OR SITE NAME.

1. Uncle John				ORDATION SERI	AL NUMBER
1. Uncle John 2.			/ HMC	406308	
3.					
4.					
5.					
6.				ED	
7.				H Z	
8.				ZOIL SEP	77
9.				P	ĈE O
10.				p w >	
			/	至/0 二	/E D
The owner(s) (claimants) of the above mining claims and sites are:  White Depth (Owner's Name - Please Print)  Owner's Name - Please Print)		Japan	Who was	T's Signature)	
Box 13, Kirkland, AZ &	6332	UKI	rkland	AZ	8433Z
(Owner's Mailing Address)		(Ci	ty)	(State)	(Zip Code)
(Owner's Name - Please Print)			(Owner	's Signature)	
(Owner's Mailing Address)		(C:	h.)		
		(Cit	.y) 	(State)	(Zip Code)
(Owner's Name - Please Print)			(Owner	's Signature)	
40					
(Owner's Mailing Address)		(City	y)	(State)	(Zip Code)
(Owner's Name - Please Print)			(0		
			(Owner	s Signature)	
(Owner's Mailing Address)	NT	(City	y) ,	(State)	(Zip Code)
Continued on page 2)	SEP SV.	16 2014	NW / 22 9 22	il	(Zip Code)

(Owner's Name - Please Print)	(Ov.	nor'o Ciometana)	
	(OW	ner's Signature)	
(Owner's Mailing Address)	(City)	(State)	(Zip Code
(Owner's Name - Please Print)	(Own	ner's Signature)	
(Owner's Mailing Address)	(City)	(State)	(Zip Code
(Owner's Name - Please Print)	(Our	er's Signature)	
	(OWI	er s signature)	
(Owner's Mailing Address)	(City)	(State)	(Zip Code)
(Owner's Name - Please Print)	(Own	er's Signature)	
(Owner's Mailing Address)	(City)	(State)	(Zip Code)

#### **INSTRUCTIONS**

- 1. This certification is made under the provisions of 43 U.S.C. § 1744 and 30 U.S.C. §28-28k and the regulations thereunder (43 CFR Part 3830).
- 2. The claimant(s) must fill in the dates in paragraph 1 for the beginning and ending of the assessment year for which this waiver is sought.
- 3. The claimant(s) must fill in the date in paragraph 2 for the beginning of the assessment year for which this waiver is sought.
- 4. All claim and site names and BLM serial numbers must be listed for the mining claims, mill sites, and tunnel sites for which the waiver is sought.
- 5. All owners of the mining claims, mill sites, and tunnel sites and their addresses must be given.
- 6. This waiver form must be signed by all the claimants or their designated agent, in original form. If an agent is designated, a notarized designation of agent, signed by all of the claimants with proper address given, must be submitted with this waiver.
- This form must be filed no later than September 1st for the upcoming assessment year in the BLM State Office where the mining claims or sites are recorded, or the waiver cannot be granted by the BLM. (Example: To obtain a waiver for the assessment year 2012, which begins on September 1, 2011, you must qualify for and file for a waiver no later than September 1, 2011, in the proper BLM State Office.)
- For all mining claims which require assessment work, you must record an affidavit of labor on or before the December 30th immediately following the filing of this waiver. For all other mining claims or sites waived, you must record a notice of intent to hold on or before the December 30th immediately following the filing of this waiver.
- 9. Mill and tunnel sites may also be listed on this waiver and be waived from payment of the maintenance fee. A notice of intent to hold for these sites is required to be filed by the December 30th following the filing of this waiver.

FOR OFFICIAL USE ONLY

Philip C. Whitehead P.O. Box 13 Kirkland, AZ 86332-0013 PHOENIX AZ 852 02 SEP 2014 PM 3 L



BLM AZ STATE GFFIC 2014 SEP - 3 P 1: 2 PHOENIX, ARIZONA

B.L.M.

One N. Central Ave - Suite 800

Phoenix Az 35004 - 4427

AttN. RE ANN Myers

==:004442700

### Mr. Philip C. Whitehead

Lind onclosed "Current Maintenance fee Waiver Certification form" As Por your latter of 21 Aug 2014 SEP -3

Form 3830-2 (March 2007)

## UNITED STATES DEPARTMENT OF THE INTERIOR BUREAU OF LAND MANAGEMENT

#### MAINTENANCE FEE WAIVER CERTIFICATION



FORM APPROVED OMB NO. 1004-0114 Expires: February 28, 2010

#### SEE INSTRUCTIONS ON REVERSE

1. This small miner waiver is filed for the assessment year beginning at noon on September 1, 2014 and ending at noon on September 1, 2015

2. The undersigned and all related parties owned ten or fewer mining claims, mill, or tunnel sites located and maintained on Federal lands in the United States of America on September 1, 2014

3. The undersigned have performed the assessment work required by law for each mining claim listed prior to filing this waiver and understand that by filing this form; an affidavit of assessment work must be recorded by the December 30th following the filing of this waiver.

4. The undersigned understand that if the assessment work obligation has not yet come due under 30 U.S.C. 28 (for those claims in their first assessment year only); a notice of intent to hold reciting this condition must be recorded by the December 30th following the filing of this waiver.

5. The undersigned understand that mill and tunnel sites may also be listed upon this waiver and be waived from payment of the maintenance fee; and that a notice of intent to hold for these sites is required to be recorded by the December 30th immediately following the filing of this waiver.

6. The undersigned understand and acknowledge that pursuant to 43 U.S.C. 1212 and 18 U.S.C. 1001; the filing or recording of a false, fictitious, or fraudulent document with the Bureau of Land Management may result in a fine of up to \$250,000, a prison term not to exceed five years, or both.

7. The mining claims, mill or tunnel sites for which this waiver from payment of the maintenance fees is requested are:

2 0	CLAIM OR SITE	NAME	BLM RECORDATION SERIAL NUMBER
. Unc	le John		V AMC 404308
2. 1			
3.			PH 2011
4.			HOE AR
5.			OEN AT S
5.			× ® ATV
7.			ARI TO O
3.	, since		2: 20
Э.			MAZSTATE OFFICE PHOENIX. ARIZONA
10.			
Box 13	er's Name - Please Print)	nd sites are:	(Owner's Signature)
Philip Whii Box 13	thend	Ad sites are:  84332 (Zip Code)	(Owner's Signature)
Philip Whin (Owner (Owner (Owner (Okre) (Okr	Street or P.O. Box) (State)	8433Z	
Philip Whin (Owner (Owner (Owner (Okre) (Okr	Street or P.O. Box	8433Z	(Owner's Signature)
Philip White (Owner of City)  Rox 13  Kirk And (City)	Street or P.O. Box) (State)	8433Z	
Philip White (Owner of City)  Rox 13  Kirk Aud (City)	Street or P.O. Box) (State)  (State)	8433Z	
Philip Whin (Owne  Box 13  Kirk And (City)  (Owne	Street or P.O. Box) (State)  Street or P.O. Box) (State)	86332 (Zip Code)	
Philip White (Owner Box 13 Kirk And (City) (Owner City)	Street or P.O. Box) (State)  Street or P.O. Box) (State)	86332 (Zip Code)	
Philip White (Owner City)  (Owner City)  (Owner City)	Street or P.O. Box) (State)  Street or P.O. Box) (State)  Street or P.O. Box) (State)	86332 (Zip Code)	(Owner's Signature)

(Owner's Name - Please Print)	(0	(Owner's Signature)				
(Street or P.O. Box)	(City)	(State)	(Zip Code)			
(Owner's Name - Please Print)	(0	Owner's Signature)				
(Street or P.O. Box)	(City)	(State)	(Zip Code)			
(Owner's Name - Please Print)	. (0	Owner's Signature	BLM A			
(Street or P.O. Box)	(City)		(Zip Code)			
			∞ <b>₹</b> ₩			
(Owner's Name - Please Print)	(0	Owner's Signature)	U OFF			
(Street or P.O. Box)	(City)	(State	(Zin Code)			

INSTRUCTIONS

- This certification is made under the provisions of § 1744 of Title 43 and § 28-28k of Title 30 of the United States Code; and the regulations thereunder (43
- The claimant(s) must fill in the dates in paragraph 1 for the beginning and ending of the assessment year for which this waiver is sought.

CFR Part 3830).

- The claimant(s) must fill in the date in paragraph 2 for the beginning of the assessment year for which this waiver is sought.
- All claim and site names and Bureau of Land Management (BLM) serial numbers must be listed for the mining claims, mill sites, and tunnel sites for which the waiver is sought.
- All owners of the mining claims, mill sites, and tunnel sites and their addresses must be given.
- 6. This waiver form must be signed by all the claimants or their designated agent, in original form. If an agent is designated, a notarized designation of agent, signed by all of the claimants with proper address given, must be submitted with this waiver.
- 7. This form must be filed no later than September 1st for the upcoming assessment year in the BLM State Office where the mining claims or sites are recorded, or the waiver cannot be granted by the BLM. (Example: to obtain a waiver for the assessment year 2000, which begins at noon on September 1, 1999, you must qualify for and file for a waiver no later than September 1, 1999, in the proper BLM State Office).
- 8. For all mining claims which require assessment work, you must record an affidavit of labor on or before the December 30th immediately following the filing of this waiver. For all other mining claims or sites waived, you must record a notice of intent to hold on or before the December 30th immediately following the filing of this waiver.
- Mill and tunnel sites may also be listed upon this waiver and be waived from payment of the maintenance fee. A notice of intent to hold for these sites is required to be filed by the December 30th following the filing of this waiver.

#### NOTICE/BURDEN HOURS STATEMENT

The Privacy Act of 1974, as amended, and the regulation in 43 CFR 2.48(d) provide that you be furnished the following information in connection with the information required by this certification of waiver from rental fees.

AUTHORITY: 30 U.S.C. 28-28k; 43 U.S.C. 1201, 1457, 1740, and 1744; and 43 CFR 3830.

PRINCIPLE PURPOSE: This information is to be used to verify that the owner(s) (claimants) of a mining claim has complied with 30 U.S.C. 28f and is entitled to perform assessment work in lieu of paying the maintenance fee for the mining claims listed on this form.

ROUTINE USE: (1) Adjudication of the claimant(s) certification of waiver from paying the maintenance fee otherwise required by 30 U.S.C. 28f. (2) Disclosure may be made to appropriate Federal agencies when location is made within the agency's geographic area of responsibility. (3) Information from the record and/or the record will be transferred to the appropriate Federal, State, or local agency, or a member of the public in response to a specific request for pertinent information. (4) Information may also be provided to the Department of Justice or in a proceeding before a court or adjudicative body; or to Federal, State, local or foreign agencies when needed for enforcement of civil or criminal codes or applicable regulations concerning title rights upon the public land.

EFFECT OF NOT PROVIDING INFORMATION: Disclosure of this information is required by 30 U.S.C. 28f and 43 CFR Part 3830 for those qualified claimants wishing to take the small miner waiver allowed. Failure to supply the information required in this form to support the claimants certification of waiver from payment of the otherwise required maintenance fees will result in the waiver being disallowed and the mining claims subject to forfeiture by BLM under 30 U.S.C. 28i.

The Paperwork Reduction Act of 1995 requires us to inform you that:

This information is being collected to allow the BLM to determine if you qualify for a waiver from the payment of \$100 per mining claim or site maintenance fee established in 30 U.S.C. 28f and the implementing regulations at 43 CFR 3830. A response to this request is required in accordance with the statute to obtain your benefit.

BLM would like you to know that you do not have to respond to this, or any other, Federal agency-sponsored information collection unless it displays a currently valid OMB control number.

Public reporting burden for this form is estimated to average 20 minutes (.33 hours) per response, including time to review instructions, gathering and maintaining data, and completing and reviewing the form. Direct comments regarding this burden estimate, or any other aspect of this form, to the U.S. Department of the Interior, Bureau of Land Management, (1004-0114) Bureau Information Collection Clearance Officer (WO-630), Mail Stop 401 LS, 1849 C St, N.W., Washington, D.C. 20240.

FOR OFFICIAL USE ONLY

Mr. Philip C. Whitehead Gentlemon: Plonse Rocord -2014 Proof of labor 2015 jutont to hold & WAVIOR find onclosed \$ 7000

P120-159



2014-0036975 NOI
08/15/2014 01:53.34 PM Page: 1 of 2
Leslie M. Hoffman
OFFICIAL RECORDS OF YAVAPAI COUNTY \$10.00

Amc 406308

翻印 别心,我没有我们就是不是我们会这个人的人,我们就是不是一个人的人,他们就是一个人的人,我们们

		7	2	1
NOTICE OF INTENTION TO HOLD MINING CLAIMS/SITES When Recorded Return Document to:  Philip White nead  Box 13  KIYKAND, AZ 36332	BLM Date Stamp	HOENIX, ARIZONA	11 AUG 18 P 2:	MAZ STATE OF
Check here if this is a change of address.  Telephone: 923 - 379 - 0039  E-mail Address		A	L# :	FICE
i (We) intend to hold the claims(s) and/or site(s) listed below for the file a Notice of Intent to Hold in the county where the claim (s) is local Reason for filing a Notice of Intent to Hold instead of an assessment Maintenance fee was paid to maintain claim(s) during this assemble Mill or tunnel sites.  Claim(s) was located during the current assessment year.	ated. Work filing (check o		ve filed	lliw no k

-						
Line No.	AMC NUMBER	CLAIM/SITE NAME	COUNTY RECORDER DATA (If available)	TWP	RNG	SEC
1	406300	uncle John		11 N	4 W	23, 24
2						
3						
4						
5						
6						
7						
8						
9						
10						

BLM has deferred assessment work (attach copy of decision granting deferment, or pending petition for

deferment including date petition was filed.)



Form: MCF110 Revised June 2005 Page 1 of 2

NOTICE OF INTENTION TO HOLD MINING CLAIMS/SITES page 2

BLM Date Stamp	PHOENIX, ARIZONA	2014 AUG 18 P 2: 4	RECEIVED

1. State of Arizona, County of Philip Whiteh	and (PHILL) WHITEHEAD
say that I am a citizen of the United States, more than	State <u>PZ</u> Zip <u>SL332</u> being duly sworn, depose and eighteen years of age, that all of the facts set forth in this .S.C. 1001 pertaining to the filing of false, fictitious, or fraudulent of according to the best of my knowledge, information and belief.
4. Owner's name and address (If not shown in Items  5. Dated: 10 Aug - 14 ignature:	1-3 above).
Bureau of Land Management Arizona State Office www.az.blm.gov	No. of Claims: $1 \times 3 = 910.99$ Check No: $2639$ Init. $A \times 4$ Receipt No.: $3605532$ For BLM Use Only

Form: MCF110 Revised June 2005 Page 2 of 2

2014-0036976 08/15/2014 01:53 PM Leslie M. Hoffman OFFICIAL RECORDS OF YAVAPAI COUNTY \$15.00
PHILIP WHITEHEAD When Recorded Return Document to: !!! የቀደናው ምንባር በቀደና ሁለው? ሁለት ነገር ነው ነው እና እነተው የተመጥ ሁለም ለነበር ነው እና የመለም blook (Bill) !!! ☐ Check here is this is a change of address. Telephone: E-mail address: AFFIDAVIT OF PERFORMANCE OF ANNUAL WORK 1. State of Arizona, County of BLM Date Stamp 3. Reside at (Address) County YNA PAL State #\(\frac{\beta}{2}\) Zip \(\frac{\beta\lambda}{332}\) being duly sworn, depose and say that I am a citizen of the United States, more than eighteen years of age, and that all of the facts set forth in this affidavit, subject to the provisions and penalties of 18 U.S.C. 1001 pertaining to the filing of false, fictitious, or fraudulent statements with the United States, are true and correct according to the best of my knowledge, information and belief. 4. Owner's name and address (If not shown in Items 1-3 above). 5. That I am personally acquainted with the mining claim(s). The work and improvements were made by and at the expense of the owner(s) of said claim(s). Said contiguous group of claims, listed on this document, are situated in the (optional) Mining District; County, Arizona. AMC COUNTY RECORDER Line CLAIM/SITE NAME NUMBER TWP No. RNG DATA (If available) SEC 404308 Uncle John IIN 4 W 23,24 2

\* PHILIP WHITEHEAD



Form: MCF108 Revised June 2005 Page 1 of 2

				BLM Date Stamp		PHOENIX. ARIZONA	BLM AZ STATE OFFIC
7							
8							
9						·—	
10		!					
7. That  8. That  9. Dates	aid claim(s) or guous group of the following pthe the work and in the work and		guous group of clair not including the local property of the work and group of clair and	in and improvements for the becation work.	ovements wents we all,	vere don wholly d ed herei	ne and performed or partly outside of
Notary F	Public M	randa J. S	mti			Notary Y	ANDA L. SMITH Public - State of Arizona AVAPAI COUNTY Commission Expires May 1, 2017
Bureau Arizona www.az	of Land Manag State Office blm.gov	jement	No. of Claim Check No.: S Receipt No.: For BLM Use	3105	x \$\$ = 2 Init. A 532	\$10	29

Form: MCF108 Revised June 2005 Page 2 of 2

This form is available from the Arizona Department of Mines & Mineral Resources and may be reproduced.

P. Whitehead PHOENIX AZ 852 Box 13 KirklAnd, AZ Slo 332 15 ALG 2014 FM 5 L RECEIVED BLM AZ STATE OFFICE 2014 AUG 18 P 2: 48 PHOENIX, ARIZONA B. L. M. One N. Central Ave

Atho Mining Claims

Phoenix, AZ 35004-2203

# United States Department of the Interior Bureau of Land Management

LANDS/RECREATION & PLANNING ONE N CENTRAL AVE PHOENIX, AZ 85004 -2203 Phone: 602-417-9200



No:

3105532

**Transaction #: 3197185** 

Date of Transaction: 08/19/2014

#### **CUSTOMER:**

PHILIP C WHITEHEAD

PO BOX 13

KIRKLAND,AZ 86332-0013 US

LINE #	QTY	DESCRIPTION	REMARKS	UNIT PRICE	TOTAL
1	1.00	LOCATABLE MINERALS / MINING CLAIMS-NOT NEW-UNADJUD,ONE AUTH NO. ONLY / MINING CLAIM MONEY RECEIVED CASES: AMC406308/\$20.00	MAINT FEE WAIVER (1) 2015 / POL (1) 2014 / NOI (1) 2014	- n/a -	20.00
- 1 - 7			TOTA	L:	\$20.00

		PAYMENT INFORMATION		
1	AMOUNT:	20.00	POSTMARKED:	08/15/2014
	TYPE:	CHECK	RECEIVED:	08/18/2014
	CHECK NO:	2639		
	NAME:	WHITEHEAD, PHILIP C PO BOX 13 KIRKLAND AZ 86332-0013 US		

F	REMARKS

This receipt was generated by the automated BLM Collections and Billing System and is a paper representation of a portion of the official electronic record contained therein.

Form 3830-2 (March 2007)

#### UNITED STATES DEPARTMENT OF THE INTERIOR BUREAU OF LAND MANAGEMENT



#### MAINTENANCE FEE WAIVER CERTIFICATION

#### SEE INSTRUCTIONS ON REVERSE

1. This small miner waiver is filed for the assessment year beginning at noon on September 1, 2013 and ending at noon on September 1,2014

The undersigned and all related parties owned ten or fewer mining claims, mill, or tunnel sites located and maintained on Federal lands in the United States of America on September 1, 2013

3. The undersigned have performed the assessment work required by law for each mining claim listed prior to filing this waiver and understand that by filing this form; an affidavit of assessment work must be recorded by the December 30th following the filing of this waiver.

The undersigned understand that if the assessment work obligation has not yet come due under 30 U.S.C. 28 (for those claims in their first assessment year only); a notice of intent to hold reciting this condition must be recorded by the December 30th following the filing of this waiver.

5. The undersigned understand that mill and tunnel sites may also be listed upon this waiver and be waived from payment of the maintenance fee; and that a notice of intent to hold for these sites is required to be recorded by the December 30th immediately following the filing of this waiver.

6. The undersigned understand and acknowledge that pursuant to 43 U.S.C. 1212 and 18 U.S.C. 1001; the filing or recording of a false, fictitious, or fraudulent document with the Bureau of Land Management may result in a fine of up to \$250,000, a prison term not to exceed five years, or both.

	CLAIM OR SITI	NAME	BLM RECORDATION SERIAL NUMBI
Uncle Jo			✓ AMC 406308
oncre of	OTITI		V AMC 406308
	•	- 1-7	
).			
ne owner(s) (claimants) of the	he above mining claims	and sites are:	
Philip Whitehead		1	The Manual
(Owner	's Name - Please Print)		(Gwner's Signature)
30x 13	treet or P.O. Roy)		
Kirkland	treet or P.O. Box) Arizona	86332	
(City)	(State)	(Zip Code)	
(Owner	's Name - Please Print)		(Owner's Signature)
(0)	DO D		
(8)	treet or P.O. Box)		
(City)	(State)	(Zip Code)	
(Owner	's Name - Please Print)		(Owner's Signature)
			# <b>3 3</b>
(Si	reet or P.O. Box)		A A A
(City)		(Zip Code)	X Z SEC
Continued on page 2)			
SEL OF ST. A. ST		9	Here O'in Compale 2 2 2 2 2 2 2 2 2 2 2 2 2 2 2 2 2 2 2
10 N 10		4	Nerel in Compale N 3
27 24 983			1 15 13 22

(Owner's Name - Please Print)	(Owner's Signature)
(Street or P.O. Box)	(City) (State) (Zip Code)
(Owner's Name - Please Print)	(Owner's Signature)
(Street or P.O. Box)	(City) (State) (Zip Code)
(Owner's Name - Please Print)	(Owner's Signature)
(Street or P.O. Box)	(City) (State) (Zip Code)
(Owner's Name - Please Print)	(Owner's Signature)
(Street or P.O. Box)	(City) (State) (Zip Code)
<ol> <li>This certification is made under the provisions of § 1744 of Title 43 and § 28-28k of Title 30 of the United States Code; and the regulations thereunder (43 CFR Part 3830).</li> <li>The claimant(s) must fill in the dates in paragraph 1 for the beginning and ending of the assessment year for which this waiver is sought.</li> <li>The claimant(s) must fill in the date in paragraph 2 for the beginning of the assessment year for which this waiver is sought.</li> <li>All claim and site names and Bureau of Land Management (BLM) serial numbers must be listed for the mining claims, mill sites, and tunnel sites for which the waiver is sought.</li> <li>All owners of the mining claims, mill sites, and tunnel sites and their addresses must be given.</li> <li>This waiver form must be signed by all the claimants or their designated agent, in original form. If an agent is designated, a notarized designation of agent, signed by all of the claimants with proper address given, must be submitted with this waiver.</li> </ol>	7. This form must be filed no later than September 1st for the upcoming assessment year in the BLM State Office where the mining claims or sites are recorded, or the waiver cannot be granted by the BLM. (Example: to obtain a waiver for the assessment year 2000, which begins at noon on September 1, 1999, you must qualify for and file for a waiver no later than September 1, 1999, in the proper BLM State Office).  8. For all mining claims which require assessment work, you must record an affidavit of labor on or before the December 30th immediately following the filing of this waiver. For all other mining claims or sites waived, you must record a notice of intent to hold on or before the December 30th immediately following the filing of this waiver.  9. Mill and tunnel sites may also be listed upon this waiver and be waived from payment of the maintenance fee. A notice of intent to hold for these sites is required to be filed by the December 30th following the filing of this waiver.  HOURS STATEMENT  The Paperwork Reduction Act of 1995 requires us to inform you that: This information is being collected to allow the BLM to determine if you qualify for a waiver from the payment of \$100 per mining claim or site maintenance fee established in 30 U.S.C. 28f and the implementing regulations at 43 CFR 3830. A response to this request is required in accordance with the statute to obtain your benefit.  BLM would like you to know that you do not have to respond to this, or any other, Federal agency-sponsored information collection unless it displays a currently valid OMB control number.
ROUTINE USE: (1) Adjudication of the claimant(s) certification of waiver from paying the maintenance fee otherwise required by 30 U.S.C. 28f. (2) Disclosure may be made to appropriate Federal agencies when location is made within the agency's geographic area of responsibility. (3) Information from the record and/or the record will be transferred to the appropriate Federal, State, or local agency, or a member of the public in response to a specific request for pertinent information.  (4) Information may also be provided to the Department of Justice or in a proceeding before a court or adjudicative body; or to Federal, State, local or foreign agencies when needed for enforcement of civil or criminal codes or applicable regulations concerning title rights upon the public land.  EFFECT OF NOT PROVIDING INFORMATION: Disclosure of this information is required by 30 U.S.C. 28f and 43 CFR Part 3830 for those qualified claimants wishing to take the small miner vaiver allowed. Failure to supply the information required in this form to support the claimants certification of waiver from payment of the enterwise required maintenance fees will result in the waiver being disallowed and the mining claims subject to forfeiture by BLM under 30 U.S.C. 28i.	Public reporting burden for this form is estimated to average 20 minutes (.33 hours) per response, including time to review instructions, gathering and maintaining data, and completing and reviewing the form. Direct comments regarding this burden estimate, or any other aspect of this form, to the U.S. Department of the Interior, Bureau of Land Management, (1004-0114) Bureau Information Collection Clearance Officer (WO-630), Mail Stop 401 LS, 1849 C St., N.W., Washington, D.C. 20240.  FOR OFFICIAL USE ONLY
ANOTHER S ANOTHER S	ARIZONA  ARI

When Recorded Retu						
Philip Whitehe	ad	71110				•
Box 13 Kirkland, AZ	06323	IHIS	IS A CON	FORMED COP	Y OF INST	RUMENT
						d'UL
18- 10-24		I FSI	EM UN	FMAN, RECO	<u> </u>	<u> </u>
After and the second	s is a change of address.			TMAN, RECC		
Telephone: 928 37	<b>79-</b> 0039	***************************************	1 1	MMAI		DEPUTY
E-mail-address.						
	Sales		•			
	in the second se					
	**					
AFTID DUT OF DEED		<del></del>				
AFFIDAVII OF PERF	ORMANCE OF ANNUAL W	ORK		<del></del>	7	
					ş	₩ .¥
1. State of Arizona, Co	ounty of Yavapa1		s: BL	M	Z	<b>5</b> 73
2.I(Name) Philip Whitehead			Dat		GENIX. ARIZON	- ST
3. Reside at (Address)	Box 13		- Star	mp	<b>A</b>	
o. Mooide at (Madress)	)		-		7	りので
					2	
City Kirkland  State AZ Zip 86332 eighteen years of age, U.S.C. 1001 pertaining	2 being duly sworn, de	epose and say that I	subject to	n the provinier	a and no.	
State AZ Zip 86332 eighteen years of age, U.S.C. 1001 pertaining correct according to the	2 being duly sworn de	epose and say that I orth in this affidavit, s, or fraudulent stat	subject to	n the provinier	a and no.	s, more than
State AZ Zip 86332 eighteen years of age, U.S.C. 1001 pertaining correct according to the	being duly sworn, de and that all of the facts set for to the filing of false, fictitious e best of my knowledge, info	epose and say that I orth in this affidavit, s, or fraudulent stat	subject to	n the provinier	a and no.	s, more than
State AZ Zip 86332 eighteen years of age, U.S.C. 1001 pertaining correct according to th 4. Owner's name and a 5. That I am personally	being duly sworn, de and that all of the facts set for to the filing of false, fictitious e best of my knowledge, info	epose and say that I orth in this affidavit, s, or fraudulent staturmation and belief. In a second sec	subject to	o the provision ith the United when the United over the the United Ove	ns and per States, ar	s, more than nalties of 18 re true and
State AZ Zip 86332 eighteen years of age, U.S.C. 1001 pertaining correct according to the 4. Owner's name and a 5. That I am personally expense of the owner(s	being duly sworn, de and that all of the facts set for the filing of false, fictitious e best of my knowledge, informaddress (If not shown in Item acquainted with the mining of s) of said claim(s). Said continuing of said claim(s).	epose and say that I orth in this affidavit, s, or fraudulent staturmation and belief. In a second sec	subject to ements we and improve ms, listed	o the provision ith the United when the United over the the United Ove	e made by	s, more than nalties of 18 re true and
State AZ Zip 86332 eighteen years of age, U.S.C. 1001 pertaining correct according to th 4. Owner's name and a state of the owner stall all and Grove  Line NUMBER 1 406308	being duly sworn, de and that all of the facts set for to the filing of false, fictitious e best of my knowledge, informaddress (If not shown in Item acquainted with the mining es) of said claim(s). Said continuous (optional) Mining District;  CLAIM/SITE NAME	epose and say that I orth in this affidavit, s, or fraudulent statemation and belief. Is 1-3 above).  claim(s). The work iguous group of claim Yavapai	subject to ements we and improve ms, listed	o the provision ith the United overnents were lon this docur	e made by nent, are s	and at the
State AZ Zip 86332 eighteen years of age, U.S.C. 1001 pertaining correct according to the 4. Owner's name and a state of the content of the c	being duly sworn, de and that all of the facts set for to the filing of false, fictitious e best of my knowledge, informaddress (If not shown in Item acquainted with the mining es) of said claim(s). Said continuous (optional) Mining District;  CLAIM/SITE NAME	epose and say that I orth in this affidavit, s, or fraudulent statemation and belief. Is 1-3 above).  claim(s). The work iguous group of claim Yavapai	subject to ements we and improve ms, listed	ovements were lon this docur	e made by nent, are s	and at the situated in the
State AZ Zip 86332 eighteen years of age, U.S.C. 1001 pertaining correct according to the 4. Owner's name and a state of the state of the owner st	being duly sworn, de and that all of the facts set for to the filing of false, fictitious e best of my knowledge, informaddress (If not shown in Item acquainted with the mining es) of said claim(s). Said continuous (optional) Mining District;  CLAIM/SITE NAME	epose and say that I orth in this affidavit, s, or fraudulent statemation and belief. Is 1-3 above).  claim(s). The work iguous group of claim Yavapai	subject to ements we and improve ms, listed	ovements were lon this docur	e made by nent, are s Arizona.  RNG	and at the situated in the
State AZ Zip 86332 eighteen years of age, U.S.C. 1001 pertaining correct according to the 4. Owner's name and a second se	being duly sworn, de and that all of the facts set for to the filing of false, fictitious e best of my knowledge, informaddress (If not shown in Item acquainted with the mining es) of said claim(s). Said continuous (optional) Mining District;  CLAIM/SITE NAME	epose and say that I orth in this affidavit, s, or fraudulent statemation and belief. Is 1-3 above).  claim(s). The work iguous group of claim Yavapai	subject to ements we and improve ms, listed	ovements were lon this docur	e made by nent, are s Arizona.  RNG	and at the situated in the
State AZ Zip 86332 eighteen years of age, U.S.C. 1001 pertaining correct according to th 4. Owner's name and a  5. That I am personally expense of the owner(s) alnut Grove    Line   AMC   NUMBER   1 406308	being duly sworn, de and that all of the facts set for to the filing of false, fictitious e best of my knowledge, informaddress (If not shown in Item acquainted with the mining es) of said claim(s). Said continuous (optional) Mining District;  CLAIM/SITE NAME	epose and say that I orth in this affidavit, s, or fraudulent statemation and belief. Is 1-3 above).  claim(s). The work iguous group of claim Yavapai	subject to ements we and improve ms, listed	ovements were lon this docur	e made by nent, are s Arizona.  RNG	and at the situated in the

Form: MCF108 Revised June 2005 Page 1 of 2

RECORDERS MEMO: LEGIBILITY
QUESTIONABLE FOR GOOD REPRODUCTION

# ENTERED INTO COMPUTER

	BLM Date Stamp	MIN AZ STATE OFFICE
7		
86		
95		
6. That between the dates starting at 12 o'clock noon o	on September 1, 20 12 and energy are and energy are worth of work and improvement	ding at 12 o'clock noon on
7. That the following persons were employed to perform 8. That the work and improyements performed were: _ road repair at creek crossing. Dug tr	Clean op trash left/	
9. Dated://o-k/g / 3Signature:	May Mille	m
SUBSCRIBED AND SWORN TO before me, a Notary  By: Philip Whitchead.	public, this day of	HELENE E. SCHAFFER Notary Public - State of Arizona
Notary Public Delene Each		YAVAPAI COUNTY My Commission Expires July 18, 2016
My Commission Expires  Bureau of Land Management  Arizona State Office  www.az.blm.gov	No. of Claims: 1 Check No.: 2415 In Receipt No.: 28317 For BLM Use Only	x \$5 \$10.00 it. \$4.64-
RECORDERS MEMO: LEGIBILITY QUESTIONABLE FOR GOOD REPRODUCTION		Form: MCF108

Form: MCF108 Revised June 2005 Page 2 of 2


THIS IS A CONFORMED COPY OF INS	TRUMEN
THIS IS A CONFORMED COPY OF INS RECORDED ON DATE /////// TIME IN BOOK 44 PAGE 3	J.Ud
IN BOOK 49 18 PAGE 30	18
LESLIE M. HOFFMAN, RECORDER	DEDIM.
	UEPU 1 1

NOTICE OF INTENTION TO HOLD MINING CLAI When Recorded Return Document to: Philip Whitehead Box 13	IMS/SITES	BLM Date				
Kirkland, AZ 86332	<del>-</del> , . =	Stamp		3	3	3
	-			ENI	È	A 7.3
Check here if this is a change of address. Telephone: 928 379-0039	_		•	C. ARI	る。	SSEW
E-mail Address	_	<u> </u>		707	N	<u> </u>
I (We) intend to hold the claims(s) and/or site(s) lis file a Notice of Intent to Hold in the county where the Reason for filing a Notice of Intent to Hold instead  Maintenance fee was paid to maintain claim(somillow) Mill or tunnel sites.  Claim(s) was located during the current assessor BLM has deferred assessment work (attach condeferment including date petition was filed.)	ne claim (s) is locat of an assessment ( s) during <u>this</u> asses esment year.	ted. work filing (che sment year.	ck one):	ŕ	·	will

Line No.	AMC NUMBER	CLAIM/SITE NAME	COUNTY RECORDER DATA (If available)	TWP	RNG	SEC
1	406308	Uncle John		11 N	4 W	23, 26
2						
3						
4						
5						
6						
7						
8						
9						
10						

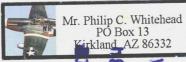
ENTERED INTO COMPUTER

Form: MCF110 Revised June 2005 Page 1 of 2 NOTICE OF INTENTION TO HOLD MINING CLAIMS/SITES page 2



1. State of Arizona, County of Yavapai	
2.1(Name) Philip Whitehead	
3. Reside at (Address) Box 13	
City Kirkland County Yavapai S say that I am a citizen of the United States, more than	State AZ Zip 86332 being duly sworn, depose and eighteen years of age, that all of the facts set forth in this .S.C. 1001 pertaining to the filing of false, fictitious, or fraudulent according to the best of my knowledge, information and belief.
4. Owner's name and address (If not shown in Items	
5. Dated: 7 July 2013 Signature:	y them
Bureau of Land Management Arizona State Office www.az.blm.gov	No. of Claims: $x $5 = 6/0.99$ Check No: $24/5$ Init. $4 \cdot 4$ Receipt No.: $283/769$ For BLM Use Only

Form: MCF110 Revised June 2005 Page 2 of 2



ZII JUL 12 P. 2. 3 THOENIX. ARIZONA

PHOENIX AZ 852

11 3L1 2013 PMB1



B. L. M. Minerals Div.
ONE NORTH CENTRAL AVE
PHOENIX, AZ. 85004-2203




PHOENIX AZ 852



B. L. M. Minerals Div.
ONE NORTH CENTRAL AVE
PHOENIX, AZ. 85004-2203

esocaaa2700

ինիկներիովՈւրդնիսիներինորոկիրիոնինի



## United States Department of the Interior Bureau of Land Management

Receipt

LANDS/RECREATION & PLANNING ONE N CENTRAL AVE PHOENIX, AZ 85004 -2203

No:

2831769

PHOENIX, AZ 85004 -2203 Phone: 602-417-9200 **Transaction #:** 2917218

CUSTOMER:

ENTERED INTO COMPUTER

PHILIP C WHITEHEAD

Date of Transaction: 07/15/2013

PO BOX 13

KIRKLAND,AZ 86332-0013 US

LINE #	QTY	DESCRIPTION	REMARKS	UNIT PRICE	TOTAL
1	1.00	HCT AINS NICT NIEW LINEALTH AND CONTE	MAINT FEE WAIVER 2014 / NOI (1) 2014 / POL (1) 2013	- n/a -	20.00
			TOTA	L:	\$20.00

PAYMENT INFORMATION							
1	AMOUNT:	20.00	POSTMARKED:	07/11/2013			
	TYPE:	CHECK	RECEIVED:	07/12/2013			
	CHECK NO:	2415					
	11	WHITEHEAD, PHILIP C					
,	11 1	PO BOX 13					
		KIRKLAND AZ 86332-0013 US					

REMARKS	

This receipt was generated by the automated BLM Collections and Billing System and is a paper representation of a portion of the official electronic record contained therein.

# BUREAU OF LAND MANAGEMENT MINING CLAIMS

(LIVE) Serial Register Page

Run Date/Time:

07/15/2013 03:34 PM

**Total Acres** 

20.660

Serial Number AMC406308

Page 1 of 1

Lead File Number AMC406308

01 05-10-1872;017STAT0091;30USC26,28,34 Case Type 384101: LODE CLAIM

Claim Name: UNCLE JOHN

Commodity:

Case Disposition: ACTIVE

Guod Biopodition / 19111 =

Required Maintenance Fee: \$140.00

·					
Name & Addres	s				Int Rel
WHITEHEAD PH	ILIP	PO BOX 13	KIRKLAND,	AZ 86332-0013	CLAIMANT
Mer Twp Rng	Soc	Ouadrant	District/Field Office	C	ounty .
14 0110N 004			AYAMPA FO	YAVAPAI	James
14 0110N 004			AYAMPA FO	YAVAPAI	
Act Date _	Code	Action	Action Remarks		Receipt Number
01/24/2011	403	LOCATION DATE			
03/07/2011	395	RECORDATION NOTICE RECD	1		2305341
07/12/2013	483	SMALL MINER CERT FILED	2014		
07/12/2013	480	EVID OF ASSMT FILED	2013		2831769
06/25/2012	483	SMALL MINER CERT FILED	2013		
06/25/2012	480	EVID OF ASSMT FILED	2012		2596887
08/15/2011	483	SMALL MINER CERT FILED	2012		
08/15/2011	480	EVID OF ASSMT FILED	2011		2404590
03/07/2011	484	LOCATION YEAR / MAINTENANG	CE 2011		2305341
07/12/2013	488	ASSMT DOC RECEIVED	481;2014		2831769
06/25/2012	488	ASSMT DOC RECEIVED	481;2013		2596887
06/06/2011	669	LAND STATUS CHECKED			
03/07/2011	501	ACCT ADV IN LEAD FILE	AMC406308;		
02/25/2011	404	COUNTY RECORDATION	0;4790;572		

Line Nr Remarks

Form 3830-2 (Marc 2007)

## UNITED STATES DEPARTMENT OF THE INTERIOR BUREAU OF LAND MANAGEMENT

## MAINTENANCE FEE WAIVER CERTIFICATION

Ath

### Amc 406308


FORM APPROVED OMB NO. 1004-0114 Expires: February 28, 2010



#### SEE INSTRUCTIONS ON REVERSE

- 1. This small miner waiver is filed for the assessment year beginning at noon on September 1, 2012nd ending at noon on September 1, 2013
- 2. The undersigned and all related parties owned ten or fewer mining claims, mill, or tunnel sites located and maintained on Federal lands in the United States of America on September 1, 2012
- 3. The undersigned have performed the assessment work required by law for each mining claim listed prior to filing this waiver and understand that by filing this form; an affidavit of assessment work must be recorded by the December 30th following the filing of this waiver.
- 4. The undersigned understand that if the assessment work obligation has not yet come due under 30 U.S.C. 28 (for those claims in their first assessment year only); a notice of intent to hold reciting this condition must be recorded by the December 30th following the filing of this waiver.
- 5. The undersigned understand that mill and tunnel sites may also be listed upon this waiver and be waived from payment of the maintenance fee; and that a notice of intent to hold for these sites is required to be recorded by the December 30th immediately following the filing of this waiver.
- 6. The undersigned understand and acknowledge that pursuant to 43 U.S.C. 1212 and 18 U.S.C. 1001; the filing or recording of a false, fictitious, or fraudulent document with the Bureau of Land Management may result in a fine of up to \$250,000, a prison term not to exceed five years, or both.
- 7. The mining claims, mill or tunnel sites for which this waiver from payment of the maintenance fees is requested are:

CLAIM OR SITE NAME				BLM RECORDATION SERIAL NUMBER			MBER
- U	ncle John		J	AMC	406308		
	,,,,,,,,,,,,,,,,,,,,,,,,,,,,,,,,,,,,,,,						
				ere continue a marine			
1.							
).							
5.							
7.							
3.			A-40				
9.			/				
10.							
The owner(s) (claimants) of	the above mining claims	and sites are:	/ //	-/-			
Philip Whitehea	d	1	/ No Men	1/1/2	ISC.	11	,
(Owne	r's Name - Please Print)		- WA	Movine	ers Signature)		
DO Doy 12					/		
PO Box 13			0.0	, ,			
	Street or P.O. Box) Arizona	86332	0.0	, 0/			
	Street or P.O. Box) Arizona (State)	86332 (Zip Code)		, ,,			
Kirkland (S							
Kirkland (Sity)	(State)			Owne	er's Signature)		
Kirkland (S (City)	(State)			(Owne	er's Signature)		
Kirkland (S (City)	(State)			(Owne	er's Signature)	201	BL.N
(City) (Owner (S	(State)  r's Name - Please Print)  Street or P.O. Box)	(Zip Code)		(Owne	er's Signature)	2012 JU	BLMA
Kirkland (S) (City) (Owner	(State)			(Owns	er's Signature)	2012 JUN 2	AZZA SZZA
(City) (Owner (City)	(State)  r's Name - Please Print)  Street or P.O. Box)  (State)	(Zip Code)		(Owne	er's Signature)	2012 JUN 25	AZZ
(City) (Owner (City)	(State)  r's Name - Please Print)  Street or P.O. Box)	(Zip Code)		(Owne	er's Signature)	2012 JUN 25 P	AZSTAIN
(City) (Owner (City)	(State)  r's Name - Please Print)  Street or P.O. Box)  (State)	(Zip Code)		(Owne	er's Signature)	2012 JUN 25 P 2:	AZSTAIN
(City) (Owner (City)	(State)  r's Name - Please Print)  Street or P.O. Box)  (State)  r's Name - Please Print)	(Zip Code)		(Owne	er's Signature)  TOTAL  A  er's SignaturePIZONA	2012 JUN 25 P 2: 31	AZSTAT



ENTERED INTO COMPUTER

(Owner's Name - Please Print) (Owner's Signature) (Street or P.O. Box) (Zip Code) (Owner's Name - Please Print) (Owner's Signature) W T (Street or P.O. Box) (State) (ZiptCode) -1-W S m (Owner's Name - Please Print) (Owner's Signature) (Street or P.O. Box) (State) N w (Owner's Name - Please Print) (Owner's Signature) (Street or P.O. Box) (Zip Code)

#### INSTRUCTIONS

- This certification is made under the provisions of § 1744 of Title 43 and § 28-28k of Title 30 of the United States Code; and the regulations thereunder (43 CFR Part 3830)
- The claimant(s) must fill in the dates in paragraph 1 for the beginning and ending of the assessment year for which this waiver is sought.
- The claimant(s) must fill in the date in paragraph 2 for the beginning of the assessment year for which this waiver is sought.
- All claim and site names and Bureau of Land Management (BLM) serial numbers must be listed for the mining claims, mill sites, and tunnel sites for which the waiver is sought.
- All owners of the mining claims, mill sites, and tunnel sites and their addresses must be given.
- This waiver form must be signed by all the claimants or their designated agent, in original form. If an agent is designated, a notarized designation of agent, signed by all of the claimants with proper address given, must be
- 7. This form must be filed no later than September 1st for the upcoming assessment year in the BLM State Office where the mining claims or sites are recorded, or the waiver cannot be granted by the BLM. (Example: to obtain a waiver for the assessment year 2000, which begins at noon on September 1, 1999, you must qualify for and file for a waiver no later than September 1, 1999, in the proper BLM State Office).
- 8. For all mining claims which require assessment work, you must record an affidavit of labor on or before the December 30th immediately following the filing of this waiver. For all other mining claims or sites waived, you must record a notice of intent to hold on or before the December 30th immediately following the filing of this waiver.
- Mill and tunnel sites may also be listed upon this waiver and be waived from payment of the maintenance fee. A notice of intent to hold for these sites is required to be filed by the December 30th following the filing of this waiver.

#### NOTICE/BURDEN HOURS STATEMENT

The Privacy Act of 1974, as amended, and the regulation in 43 CFR 2.48(d) provide that you be furnished the following information in connection with the information required by this certification of waiver from rental fees.

AUTHORITY: 30 U.S.C. 28-28k; 43 U.S.C. 1201, 1457, 1740, and 1744; and 43 CFR 3830.

PRINCIPLE PURPOSE: This information is to be used to verify that the owner(s) (claimants) of a mining claim has complied with 30 U.S.C. 28f and is entitled to perform assessment work in lieu of paying the maintenance fee for the mining claims listed on this form.

ROUTINE USE: (1) Adjudication of the claimant(s) certification of waiver from paying the maintenance fee otherwise required by 30 U.S.C. 28f. (2) Disclosure may be made to appropriate Federal agencies when location is made within the agency's geographic area of responsibility. (3) Information from the record and/or the record will be transferred to the appropriate Federal, State, or local agency member of the public in response to a specific request for pertinent information. (4) Information may also be provided to the Department of Justice or in a proceeding before a court or adjudicative body; or to Federal, State, local or foreign agencies when needed for enforcement of civil or criminal codes or applicable regulations concerning title rights upon the public land.

EFFECT OF NOT PROVIDING INFORMATION: Disclosure of this information is required by 30 U.S.C. 28f and 43 CFR Part 3830 for those qualified claimants wishing to take the small miner waiver allowed. Failure to supply the information required in this form to support the claimants certification of waiver from payment of the otherwise required maintenance fees will result in the waiver being disallowed and the mining claims subject to forfeiture by BLM under 30 U.S.C. 28i.

The Paperwork Reduction Act of 1995 requires us to inform you that:

This information is being collected to allow the BLM to determine if you qualify for a waiver from the payment of \$100 per mining claim or site maintenance fee established in 30 U.S.C. 28f and the implementing regulations at 43 CFR 3830. A response to this request is required in accordance with the statute to obtain your benefit.

BLM would like you to know that you do not have to respond to this, or any other, Federal agency-sponsored information collection unless it displays a currently valid OMB control number.

Public reporting burden for this form is estimated to average 20 minutes (.33 hours) per response, including time to review instructions, gathering and maintaining data, and completing and reviewing the form. Direct comments regarding this burden estimate, or any other aspect of this form, to the U.S. Department of the Interior, Bureau of Land Management, (1004-0114) Bureau Information Collection Clearance Officer (WO-630), Mail Stop 401 LS, 1849 C St, N.W., Washington, D.C. 20240.

FOR OFFICIAL USE ONLY

B: 4885 P: 42 06/06/2012 12:56:49 PM \$15.00 Page: 1 of 2 2012-0031181 ADL

PO Bo	Recorded Retu <u>p Whitehea</u> v 13	<u>d</u>						
	and, AZ 8	6332						
	eck here is this	s is a change of address. 379-0039						
							~ ~	<u>B</u>
						PHOENIX, ASIZONA	DIZ JUN 2	BLM AZ ST
\FFIDA'	VIT OF PERF	ORMANCE OF ANNUAL V	WORK			<u></u>	S	1 N
		unty of Yavapai	SS:	BLM		ANOZI	π છ	ED OFFICE
. I (Nan	ne) <u>Phil</u> i	ip Whitehead		Date Stamp			32	유
. Reside	e at (Address)	Box 13		Gtanip				
				lk .				
<sub>tate</sub> AZ	Kirkland  Z_Zip 86332  Vears of age	being duly sworn d	enose and southet!	a citizen	of the Un	ited States	s, more	than
tate AZ ighteen .S.C. 10 orrect a	Z <sub>Zip</sub> 86332 years of age, of some solution of the coording to the	being duly sworn, d and that all of the facts set to the filing of false, fictitious	lepose and say that I am forth in this affidavit, sub us, or fraudulent stateme	ject to the nts with t	e provision the United	ns and per States, ar	nalties o	of 18 and
tate AZ ighteen .S.C. 10 orrect a	Z <sub>Zip</sub> 86332 years of age, of some solution of the coording to the	being duly sworn, d and that all of the facts set to the filing of false, fictition	lepose and say that I am forth in this affidavit, sub us, or fraudulent stateme	ject to the nts with t	e provision the United	ns and per States, ar	nalties o	of 18 and
ighteen S.C. 10 orrect a Conner	Z Zip 86332 years of age, 2001 pertaining coording to the 3 name and a	being duly sworn, d and that all of the facts set to the filing of false, fictitious	lepose and say that I am forth in this affidavit, sub us, or fraudulent stateme ormation and belief. ms 1-3 above).	nts with	e provision the United	ns and per States, and	nalties o	of 18 and
ighteen S.C. 10 orrect a Conner	Z Zip 86332 years of age, so 001 pertaining ccording to the r's name and a am personally of the owner(s	being duly sworn, d and that all of the facts set to the filing of false, fictitiou best of my knowledge, info ddress (If not shown in Iten acquainted with the mining ) of said claim(s). Said cont	lepose and say that I am forth in this affidavit, sub us, or fraudulent stateme ormation and belief. ms 1-3 above).	improver	e provision the United	e made by	nalties o	of 18 and the
ighteen S.C. 10 prirect a. Cowner  That I a copense	Z Zip 86332 years of age, on the coording to the coording to the company of the owner(see Grove	being duly sworn, d and that all of the facts set to the filing of false, fictitious best of my knowledge, info ddress (If not shown in Iten acquainted with the mining ) of said claim(s). Said cont (optional) Mining District;	lepose and say that I am forth in this affidavit, sub us, or fraudulent stateme ormation and belief. ms 1-3 above).  I claim(s). The work and tiguous group of claims,  Yavapai  COUNTY RECORDE	improver	nents were this docur	e made by nent, are	nalties of true and at situated	of 18 and the
ighteen S.C. 10 orrect a Owner  That I a opense Ialnut  Line No.	Z Zip 86332 years of age, 2001 pertaining coording to the r's name and a 2001 am personally of the owner(strong Coording to the Owner Coordinate C	being duly sworn, d and that all of the facts set to the filing of false, fictitiou best of my knowledge, info ddress (If not shown in Iten acquainted with the mining ) of said claim(s). Said cont (optional) Mining District;  CLAIM/SITE NAME	lepose and say that I am forth in this affidavit, sub us, or fraudulent stateme ormation and belief. ms 1-3 above).  I claim(s). The work and tiguous group of claims,  Yavapai  COUNTY RECORDE	improver	nents were this docur	e made by nent, are a	nalties of true and t	of 18 and the
tate AZ ighteen S.C. 10 orrect a Cwner  That I a cpense Ia I nut	Z Zip 86332 years of age, 2001 pertaining coording to the r's name and a 2001 am personally of the owner(strong Coording to the Owner Coordinate C	being duly sworn, d and that all of the facts set to the filing of false, fictitiou best of my knowledge, info ddress (If not shown in Iten acquainted with the mining ) of said claim(s). Said cont (optional) Mining District;  CLAIM/SITE NAME	lepose and say that I am forth in this affidavit, sub us, or fraudulent stateme ormation and belief. ms 1-3 above).  I claim(s). The work and tiguous group of claims,  Yavapai  COUNTY RECORDE	improver	nents were this docur	e made by nent, are a	nalties of true and at situated	of 18 and the
tate AZ ighteen S.C. 10 orrect a Cwner That I a cpense Valnut	Z Zip 86332 years of age, 2001 pertaining coording to the r's name and a 2001 am personally of the owner(strong Coording to the Owner Coordinate C	being duly sworn, d and that all of the facts set to the filing of false, fictitiou best of my knowledge, info ddress (If not shown in Iten acquainted with the mining ) of said claim(s). Said cont (optional) Mining District;  CLAIM/SITE NAME	lepose and say that I am forth in this affidavit, sub us, or fraudulent stateme ormation and belief. ms 1-3 above).  I claim(s). The work and tiguous group of claims,  Yavapai  COUNTY RECORDE	improver	nents were this docur	e made by nent, are a	nalties of true and at situated	of 18 and the
tate AZ ighteen S.C. 10 orrect a Cwner  That I a cpense Ial nut  Line No. 1	Z Zip 86332 years of age, 2001 pertaining coording to the r's name and a 2001 am personally of the owner(strong Coording to the Owner Coordinate C	being duly sworn, d and that all of the facts set to the filing of false, fictitiou best of my knowledge, info ddress (If not shown in Iten acquainted with the mining ) of said claim(s). Said cont (optional) Mining District;  CLAIM/SITE NAME	lepose and say that I am forth in this affidavit, sub us, or fraudulent stateme ormation and belief. ms 1-3 above).  I claim(s). The work and tiguous group of claims,  Yavapai  COUNTY RECORDE	improver	nents were this docur	e made by nent, are a	nalties of true and at situated	of 18 and the

## AFFIDAVIT OF PERFORMANCE OF ANNUAL WORK - page 2

					BLM Date Stamp		PHOENIX, ARIZONA	2012 JUN 25 P 2: 32	BLM AZSTATE OFFICE
7									
8									
9									
10									
	rk and impre	ons were emplo ovements perfo o trash lef	rmed were:	Repair vand	dalism ar	nd mainta	inance	on w	lator
crossing		9 01 0311 101	c by nun	ters and ca	allipers.	Repair r	oad at	cree	k 
Dated: Lun	16 2012s	ignature:		lea Till			,		
	AND SWO Alhil hay C	RN TO before i	ve, a Notary	THE STAD	MARY E otary Public - Si YAVAPAI C My Commission November 1	ate of Arizona OUNTY on Expires	Line	20 / 6	3_
ureau of Landrizona State ( www.az.blm.go	Office	ent		No. of Clai Check No.: Receipt No For BLM Us	:2155		= \$/ 1.4/.	0.0	70

Form: MCF108 Revised June 2005 Page 2 of 2

NOTICE OF INTENTION TO HOLD MINING CLAIMS/SITES When Recorded Return Document to: Philip Whitehead Box 13 Kirkland, AZ 86332	BLM Date Stamp	PHOENIX	2012 JUN 2	BLMAZS
Check here if this is a change of address.  Telephone: 928 379-0039  E-mail Address		. ARIZONA	25 P 2: 31	TATE OF FICE
I (We) intend to hold the claims(s) and/or site(s) listed below for the file a Notice of Intent to Hold in the county where the claim (s) is local Reason for filing a Notice of Intent to Hold instead of an assessment Maintenance fee was paid to maintain claim(s) during this assess Mill or tunnel sites.  Claim(s) was located during the current assessment year.  BLM has deferred assessment work (attach copy of decision gradeferment including date petition was filed.)	ated. t work filing (check one): essment year.		·	

Line No.	AMC NUMBER	CLAIM/SITE NAME	COUNTY RECORDER DATA (If available)	TWP	RNG	SEC
1	406308	Uncle John		11 N	4 W	23, 26
2						
3		·				
4		·				
5						
6						
7						
8						
9						
10						

Form: MCF110 Revised June 2005 Page 1 of 2

NOTICE OF INTENTION TO HOLD MINING CLAIMS/SITES page 2 BLM Date Stamp N 1. State of Arizona, County of Yavapai 2.1(Name) Philip Whitehead 3. Reside at (Address) Box 13 City Kirkland County Yavapai State AZ Zip 86332 being duly sworn, depose and say that I am a citizen of the United States, more than eighteen years of age, that all of the facts set forth in this notice, subject to the provisions and penalties of 18 U.S.C. 1001 pertaining to the filing of false, fictitious, or fraudulent statements with the United States, are true and correct according to the best of my knowledge, information and belief. 4. Owner's name and address (If not shown in Items 1-3 above) 5. Dated: 5 June, 201&ignature: No. of Claims: Bureau of Land Management Check No: 2155 Arizona State Office www.az.blm.gov Receipt No.: 259688 For BLM Use Only

Mr. Philip C. Whitehead Proof of labor - 2013 intent to hold & wavior.

P120-1591



<u>հմբինիսնանդերինընկնիրիկինընկին</u>









FRST CLASS

B.L. M. Minorals

ONE North Central Ave

Suite 800

Phoenix, Az 85004

Receipt.

### United States Department of the Interior Bureau of Land Management

Receipt

LANDS/RECREATION & PLANNING ONE N CENTRAL AVE PHOENIX, AZ 85004 -2203 Phone: 602-417-9200

No:

2596887

Transaction #: 2676816
Date of Transaction: 06/26/2012

CUSTOMER:

PHILIP C WHITEHEAD
PO BOX 13
KIRKLAND, AZ 86332-0013 US

LINE #	QIY	DESCRIPTION	REMARKS	UNIT PRICE	TOTAL
1	1.00	HCINII V / N/KINIINII + C 1 A KN/KN/KINIE V R HC H LV H 1)	MAINT FEE WAIVER (1) 2013 / POL (1) 2012 / NOI (1) 2013	- n/a -	20.00
			TOTA	L:	\$20.00

		PAYMENT INFORMATION		
1	AMOUNT:	20.00	POSTMARKED:	06/22/2012
	TYPE:	CHECK	RECEIVED:	06/26/2012
	CHECK NO:	2155		
		WHITEHEAD, PHILIP PO BOX 13 KIRKLAND AZ 86332-0013 US		

	REMARKS	
11		

This receipt was generated by the automated BLM Collections and Billing System and is a paper representation of a portion of the official electronic record contained therein.



Form 3830-2 (March 2007

## UNITED STATES DEPARTMENT OF THE INTERIOR BUREAU OF LAND MANAGEMENT

#### MAINTENANCE FEE WAIVER CERTIFICATION

# ONA

FORM APPROVED OMB NO. 1004-0114 Expires: February 28, 2010

Amc 406308

ULL 1910 July1	10710810	ONIDENCE	
SI-1 111 1 101	11 111 1111	ON REVERSE	
077 11001110	JUITUITU	OIVILVEITOL	

1. This small miner waiver is filed for the assessment year beginning at noon on September 1, 2011 and ending at noon on September 1, 2012

2. The undersigned and all related parties owned ten or fewer mining claims, mill, or tunnel sites located and maintained on Federal lands in the United States of America on September 1, 2011.

- 3. The undersigned have performed the assessment work required by law for each mining claim listed prior to filing this waiver and understand that by filing this form; an affidavit of assessment work must be recorded by the December 30th following the filing of this waiver.
- 4. The undersigned understand that if the assessment work obligation has not yet come due under 30 U.S.C. 28 (for those claims in their first assessment year only); a notice of intent to hold reciting this condition must be recorded by the December 30th following the filing of this waiver.
- 5. The undersigned understand that mill and tunnel sites may also be listed upon this waiver and be waived from payment of the maintenance fee; and that a notice of intent to hold for these sites is required to be recorded by the December 30th immediately following the filing of this waiver.
- 6. The undersigned understand and acknowledge that pursuant to 43 U.S.C. 1212 and 18 U.S.C. 1001; the filing or recording of a false, fictitious, or fraudulent document with the Bureau of Land Management may result in a fine of up to \$250,000, a prison term not to exceed five years, or both.
- 7. The mining claims, mill or tunnel sites for which this waiver from payment of the maintenance fees is requested are:

		CLAIM OR SIT	E NAME		BLM R	EC
1.	Unc	le John		/	AMC	40
2.						
3.				and the state of t		
4.						
5.						
6.						
7.						
8.						
9.						
10.					1	>
	PO Box 13	ame - Please Print)	<b>✓</b>	14	/ Oh	
	Kirkland (Street	tor P.O. Box) Arizona	86332			
	(City)	(State)	(Zip Code)			
	(Owner's N	lame - Please Print)			(Owne	er's S
	(Stree	t or P.O. Box)				
	(City)	(State)	(Zip Code)			
	(Owner's N	ame - Please Print)			(Owne	r's Sig
	(Street	t or P.O. Box)				
	(City)	(State)	(Zip Code)			

ENTERED IN COMPUTER

RS 8-18-11

(Owner's Name - Please Print)	(Owr	ner's Signature)	,
(Street or P.O. Box)	(City)	(State)	(Zip Code)
(Owner's Name - Please Print)	(Owr	er's Signature)	
(Street or P.O. Box)	(City)	(State)	(Zip Code)
(Owner's Name - Please Print)	(Own	er's Signature)	
(Street or P.O. Box)	(City)	(State)	(Zip Code)
(Owner's Name - Please Print)	(Own	er's Signature)	
(Street or P.O. Box)	(City)	(State)	(Zip Code)
INSTRU	ICTIONS		
<ol> <li>This certification is made under the provisions of § 1744 of Title 43 and § 28-28k of Title 30 of the United States Code; and the regulations thereunder (43 CFR Part 3830).</li> <li>The claimant(s) must fill in the dates in paragraph 1 for the beginning and ending of the assessment year for which this waiver is sought.</li> <li>The claimant(s) must fill in the date in paragraph 2 for the beginning of the assessment year for which this waiver is sought.</li> <li>All claim and site names and Bureau of Land Management (BLM) serial numbers must be listed for the mining claims, mill sites, and tunnel sites for which the waiver is sought.</li> <li>All owners of the mining claims, mill sites, and tunnel sites and their addresses must be given.</li> <li>This waiver form must be signed by all the claimants or their designated agent, in original form. If an agent is designated, a notarized designation of agent, signed by all of the claimants with proper address given, must be submitted with this waiver.</li> </ol>	7. This form must be filed no assessment year in the BLM S recorded, or the waiver cannot waiver for the assessment yea 1999, you must qualify for an 1999, in the proper BLM State 6.  8. For all mining claims which affidavit of labor on or before filing of this waiver. For all record a notice of intent to hol following the filing of this waiver.  9. Mill and tunnel sites may also payment of the maintenance frequired to be filed by the Decord	tate Office where the mining to be granted by the BLM. (Er 2000, which begins at not dile for a waiver no late Office).  require assessment work, the December 30th immediation or site do no refere the December.  be listed upon this waiver ee. A notice of intent to he	g claims or sites are ixample: to obtain a bon on September 1, or than September 2, or than September 3, or than S
NOTICE/BURDEN F	HOURS STATEMENT		
The Privacy Act of 1974, as amended, and the regulation in 43 CFR 2.48(d) provide that you be furnished the following information in connection with the information required by this certification of waiver from rental fees.  AUTHORITY: 30 U.S.C. 28-28k; 43 U.S.C. 1201, 1457, 1740, and 1744; and 43 CFR 3830.	The Paperwork Reduction Act of 19 This information is being collected for a waiver from the payment of established in 30 U.S.C. 28f and the response to this request is required benefit.	I to allow the BLM to dete \$100 per mining claim or e implementing regulations	rmine if you qualify site maintenance fee at 43 CFR 3830. A
PRINCIPLE PURPOSE: This information is to be used to verify that the owner(s) (claimants) of a mining claim has complied with 30 U.S.C. 28f and is entitled to perform assessment work in lieu of paying the maintenance fee for the mining claims listed on this form.	BLM would like you to know that you do not have to respond to this, or any other Federal agency-sponsored information collection unless it displays a currently valid OMB control number.		
ROUTINE USE: (1) Adjudication of the claimant(s) certification of waiver from paying the maintenance fee otherwise required by 30 U.S.C. 28f. (2) Disclosure may be made to appropriate Federal agencies when location is made within the agency's geographic area of responsibility. (3) Information from the record and/or the record will be transferred to the appropriate Federal, State, or local agency, or a member of the public in response to a specific request for pertinent information (4) Information may also be provided to the Department of Justice or in a proceeding before a court or adjudicative body; or to Federal, State, local or foreign agencies when needed for enforcement of civil or criminal codes or applicable regulations concerning title rights upon the public land.	Public reporting burden for this a hours) per response, including maintaining data, and completing regarding this burden estimate, of Department of the Interior, Bure Information Collection Clearance CSt, N.W., Washington, D.C. 20240.	time to review instructions and reviewing the fond or any other aspect of the	ons, gathfring and Direct comments form, to the U.S. (1004-0114) Bureau 401 LS 1249 C
EFFECT OF NOT PROVIDING INFORMATION: Disclosure of this information is required by 30 U.S.C. 28f and 43 CFR Part 3830 for those qualified claimants wishing to take the small miner waiver allowed. Failure to supply the information required in this form to support the claimants certification of waiver from payment of the otherwise required maintenance fees will result in the waiver being disallowed and the mining claims subject to forfeiture by BLM under 30 U.S.C. 28i.		ANOZ	90

\_lo ⇒F YAVAPAI COUNTY \$14.00 2011-0040697

B: 4826 P: 592 08/04/2011 12:59:31 PM NOI \$14.00 Page: 1 of 2 2011-0040697


NOTICE OF INTENTION TO HOLD MINING CLAIMS/SITES When Recorded Return Document to: J Philip White acad Box 13 Kirkland, AZ 86332	BLM Date Stamp	PHOENIX, ARIZONA	2011 AUG 15 A	BLM AZ STATE O
Check here if this is a change of address.  Telephone: 926-379-0039		ONA	두	OFFICI
E-mail Address	<u> </u>			<u>_</u>  m
I (We) intend to hold the claims(s) and/or site(s) listed below for the cale file a Notice of Intent to Hold in the county where the claim (s) is located Reason for filing a Notice of Intent to Hold instead of an assessment wo Maintenance fee was paid to maintain claim(s) during this assessment will or tunnel sites.  Claim(s) was located during the current assessment year.  BLM has deferred assessment work (attach copy of decision grantideferment including date petition was filed.)	l. rk filing (check on nent year.	e):		or will

Line No.	AMC NUMBER	CLAIM/SITE NAME	COUNTY RECORDER DATA (If available)	TWP	RNG	SEC
1	406308	UNCLE JOHN		IIN	4 W	23,24
2						
3						
4						
5						
6						
7						
8						
9						
10						

Form: MCF110 Revised June 2005 Page 1 of 2

NOI

NOTICE OF INTENTION TO HOLD MINING CLAIMS/SITES page 2



	— řří
1. State of Arizona, County of	/
2. I (Name) Philip Whitche	Ad
3. Reside at (Address) Box 13	
notice, subject to the provisions and penalties of 18 i	State 72 Zip 64332 being duly sworn, depose and n eighteen years of age, that all of the facts set forth in this J.S.C. 1001 pertaining to the filing of false, fictitious, or fraudulent ect according to the best of my knowledge, information and belief.
4. Owner's name and address (If not shown in Items	-/-Y / ·
5. Dated: 3 fuq Zo II Signature:	y Menn
Bureau of Land Management Arizona State Office www.az.blm.gov	No. of Claims: x \$\$0=\$10.00  Check No: 1920

Form: MCF110 Revised June 2005 Page 2 of 2



NECEIVED

UM AZ STATE OFFICE

ZUI AUG 12 P 2: 35

PHDENIX, ARIZONA

THEYENIX AZ 850



BUREAU OF LAND MANAGEMENT
ONE N Central Ave., Suite 800
PHOENIX ARIZONA. 85004

	—A NOTE FROM	
	Philip C. Whiteho	<b>ead</b>
	. 1	,£ /
1uc- 1	Juliosco	10 to
		1/1/
record	Intent	to pole
		Profession State (Control of S
Jan.	1/15	
Ouna	<i>K</i>	
	————— <b>—</b>	, <u>p</u>
	<u> </u>	
	<u> </u>	i <u> </u>
		, min
	70N	<u>'</u>
	A F	BMA
10 10 10 10 10 10 10 10 10 10 10 10 10 1		



LIM AZ STATE OFFICE
ZULI AUG 12 P 2: 35
PHISENIX; ARIZONA

THEYENIX AZ 850



BUREAU OF LAND MANAGEMENT
ONE N Central Ave., Suite 800
PHOENIX ARIZONA. 85004

## United States Department of the Interior Bureau of Land Management

Receipt

LANDS/RECREATION & PLANNING ONE N CENTRAL AVE PHOENIX, AZ 85004 -2203 Phone: 602-417-9200

No:

2404590

Transaction #: 2479836 Date of Transaction: 08/15/2011		
	CUSTOMER:	
PHILIP C WHITEHEAD PO BOX 13 KIRKLAND,AZ 86332-0013 US		

LINE #	QTY	DESCRIPTION	REMARKS	UNIT PRICE	TOTAL
1	1.00	MINING CLAIM MONEY RECEIVED	MAINT WAIVER (1) 2012 / NOI (1) 2011	- n/a -	10.00
			ТОТА	L:	\$10.00

		PAYMENT INFORMATION		
1	AMOUNT:	10.00	POSTMARKED:	08/11/2011
	TYPE:	CHECK	RECEIVED:	08/15/2011
	CHECK NO:	1926		
		WHITEHEAD, PHILIP C PO BOX 13 KIRKLAND AZ 86332-0013 US		

REMARKS	

This receipt was generated by the automated BLM Collections and Billing System and is a paper representation of a portion of the official electronic record contained therein.

## **NOTICE!!**

These documents have been scanned! Do not place un-scanned documents beneath this notice! Do not remove this notice from this file!

> GPO Jacket No. 560-102 Print Order 61540 Rise Business Services, LLC Job=AZ15 5/17/2019



Box Number= AZ15060



Claim Begin-End: AMC406308-AMC406308

6 Location Notices-Amendments and Supporting Documents

## MINING CLAIM STATUS REPORT

ENTERED MAR 23 2011 20	GEO Checked by MAR 23 2011
LEAD SERIAL NUMBER AMC 4003	O O thru AMC
# OF CLAIMS & TYPE	CHARGES
#LODE	Location Fee @ \$34 = \$
# PLACER	Processing Fee @ \$15 = _\$
# ASSOCIATION PLACER	Maintenance Fee @ \$140 = _\$
# MILL SITE	Overage ( + ) \$
# TUNNEL SITE	Shortage(-) \$
	Other Fees \$
	TOTAL \$
ARE THERE ENOUGH LOCATORS?  Yes ( ) No ( )	
Over-the-Counter ( ) Mail ( )	TIMELY FILED?  Yes (V) No ( )
LEGAL DESCRIPTION - T // R	4W SEC 20,23
T R	SEC
T R	SEC
T R	SEC
BLM ( ) FOREST SERVICE ( )	SUBJ TO PL 359: Yes ( ) No
WILDERNESS AREA: No ( ) Yes ( )	
SPLIT ESTATE - N/A() SX() PX()  Proper Notice Filed if Located on SH	
	SRHA ( ) OTHER ( )
Proper Notice Filed if Located on SH  RECONVEYED MINERALS ON BLM LANDS REQU  Open to Entry on:  COMMENTS/STATUS - VOID ( ) PARTIALL	SRHA ( ) OTHER ( )
Proper Notice Filed if Located on SH  RECONVEYED MINERALS ON BLM LANDS REQU  Open to Entry on:  COMMENTS/STATUS - VOID ( ) PARTIALL  OTHER ( )	SRHA ( ) OTHER ( )
Proper Notice Filed if Located on SH  RECONVEYED MINERALS ON BLM LANDS REQU  Open to Entry on:  COMMENTS/STATUS - VOID ( ) PARTIALL  OTHER ( )  Claimant acknowledges that portions of the fe	SRHA ( ) OTHER ( )  RA Lands? N/A ( ) Yes ( ) No ( )  IRE OPENING ORDERS FROM 1944 TO 1993 -  N/A ( )  Y VOID ( ) PVT MINERALS ( ) WITHDRAWN LANDS (
Proper Notice Filed if Located on SH  RECONVEYED MINERALS ON BLM LANDS REQU Open to Entry on:  COMMENTS/STATUS - VOID ( ) PARTIALL OTHER ( )  Claimant acknowledges that portions of the formula printed Name of Claimant	SRHA ( ) OTHER ( )  RA Lands? N/A ( ) Yes ( ) No ( )  IRE OPENING ORDERS FROM 1944 TO 1993 -  N/A ( )  Y VOID ( ) PVT MINERALS ( ) WITHDRAWN LANDS (

■/25/2011 12:06:24 PM

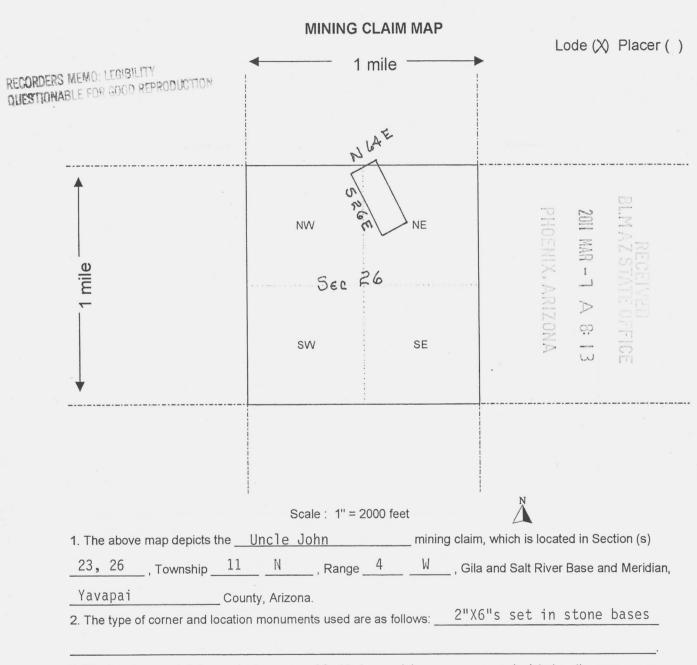
YAVAPAI COUNTY \$14.00 2011-0004429

NML

B: 4790 P: 572 01/25/2011 12:06:24 PM NML \$14.00 Page: 1 of 2 2011-0004429

LOCATION NOTICE FOR LODE MINING CLAIM	
NOTICE IS HEREBY GIVEN that theUncle_John	BLM \$
lode mining claim has been located	Date I Stamp
by Philip Whitehead whose current mailing	
address is PO Box 13, Kirkland, AZ. 86332	
	w jr
The general course of this claim is northwest to southeast	and it is situated inYavapai
County, Arizona. This claim is1500 feet in length and	600 feet in width. This claim runs
from the location monument on which this location notice is posted app	
N 26 W direction to the north end line and 750 feet in a	
end line. This claim is marked by six monuments, one at end line of the claim.  The location monument on which this notice is posted is situated within N, Range 4, Gila Salt River Base and Meridian, Ariz of the following quarter section (s), section (s), Township (s) and Range	each corner and one at the center of each  Section26, Township11_  zona and this claim encompasses portions
Section 26; and the SE4 of Section 23, all in	T 11 N, R 4 W.
Gila Salt River Base and Meridian, Arizona.	
The locality of this claim with reference to some natural object or perma	nent monument and additional information
(if any) concerning its locality are as follows: about 1000' in a	NE direction from the old stone
house at Placerita Townsite, and in the Walnut Gr	rove Mining District.
DATED AND POSTED on the ground this 24 day of VANUAL LOCATOR (s) Philip Whitehead	2ry , 20 <u>11</u> .

Form MCF100 Revised July 2005



3. The bearings and distances in degrees and feet between claim corners are as depicted on the map.

Form MCF100a Revised July 2005

## DEPARTMENT OF INTERIOR BUREAU OF LAND MANAGEMENT

**RUN DATE:** 

03/23/2011 Page 1 of 1

Input Parameters for Geographic Report with Land

System Id = CR

Admin State = AZ

Geo State = AZ

Casetype Begins With

Case Disp Txt = AUTHORIZED, CANCELLED, EXPIRED, PENDING, REJECTED, RELINQUISHED, WITHDRAWN

Mer Twp Rng =

Section =

Mtrs = 14 0110N 0040W 023, 14 0110N 0040W 026, 14 0110N 0040W 999

Commodity =

Commodity Txt =

Pending Org =

Pend Org Decode =

Total Rows Returned:

4

RUN TIME: 05:08 PM

Adm State: AZ

UNITED STATES DEPARTMENT OF INTERIOR **BUREAU OF LAND MANAGEMENT GEOGRAPHIC REPORT WITH LAND** Sorted by Meridian Township Range

**RUN DATE:** 

03/23/2011

Page 1 of 1

Serial Number:

AZA 026580

**Total Case Acres:** 

4,838.370

Casetype **Case Disp** 

14

14 0110N

Sect 0040W

026

Sur Typ Sur Num Suff

**Subdivision** 

NWSW;

**Act Pend** 

**Serial Number:** 

AZA 029808

**Total Case Acres:** 

1.000

Case Disp

**AUTHORIZED** 

0110N 0040W

Sect

Sur Typ Sur Num Suff

Subdivision

**Act Pend** 

**Act Pend** 

Casetype 380913

272011

**EXPIRED** 

**PENDING** 

026

**ALIQ** 

**ALIQ** 

NE;

**Serial Number:** 

380913

AZA 035171

**Total Case Acres:** 

5.000

**Casetype** Case Disp

14 0110N

0040W Sect Sur Typ Sur Num Suff

**Subdivision** 

ALL; NE;

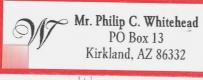
FF 023 026 FF

#### TOWNSHIP II NORTH RANGE 4 WEST OF THE GILA AND SALT RIVER MERIDIAN, ARIZONA

YAVAPAI COUNTY


STATUS OF PUBLIC DOMAIN LAND AND MINERAL TITLES

4 37.11	3 40.00 2 40.00 1 40.00	4 40.05 3 40.15 2 40.25 1 40.35	4 40.39 3 40.34 2 40.29 1 40.24	4 40.23 3 40.28 2 40.33 1 40.38	4 40.35 3 40.25 2 40.15 1 40.05	4 40.06 3 40.16 2 40.26 1 40.36	
5 37.08	+		505294 D/C			(Hin Driv)	HOEK TO SEGREGATED TRACTS
2 37.06	1	_	1	(Min Daly) 02-96-0021	_	(Min Drily) 02-95-0029 1088353 1088353 D/C All Min All Min	PRESURVEY ORNOHAL BURYEY TRACT NO T R BEC SUBDIVISION
6 37.05	<del> </del> 6	5	1109607 D/C AU Kin	922976 D/C All Min	2		
7 37.02			D.C. All 1867	ALL PAID		1135446	
1 36.98	IL 45 B/C				SG 1/29/1872	B/C All Min	
	IL 65 D/C		877781 922975 G D/C D/C (then daily)	<u> </u>			
2 36.93	370		922976 5 993229 B/C All Nin	IL 52 D/C	SEE SUPPLEMENTAL PLAT	SEE SUPPLEMENTAL PLAT	FOR ORDERS EFFECTING DISPOSAL OR USE OF
3 36.88	i i	, ,	9-1-	10 1 40.62	1112076 11 SDZC AU Min	12	UNIDENTIFIED LANDS WITHDRAWN FOR CLASSIFICATION, MINERALS, WATER AND/OR DTHER PUBLIC PURPOSES, REFER TO INDEX OF MISCELLANEOUS DOCUMENTS.
4 36.83			<b></b> _	12 30.04			DIST NO 2
223 1 36.88	IL 65 B/C	IL 50 D/C	IL 45 D/C		2.43801 D/C		NDS 291 NE
	92		]	(MinDnly) 02-96- 0021 299 386			
2 37.03	IL 69			993230 877787 D/C	SEE SUPPLEMENTAL PLAT	SEE SUPPLEMENTAL PLAT	
3 37.18		17	16	D/C All Mn	14	13	
4 37.33	46	R 45	<b> </b>	1112076 D/C All Nin (Nin Daly) 02-96-0021			
15	112		SG 1/29/1872	922976 1004075 D/C All Hin D/C All Hin	_		
1 37.44 424 B/C		659 519241 48 D/C D/C		2 40.49 1 40.49	2 51.09	2 39.75   1 39.75   7	
20, 6 37.51	1034097			(Hin Dnly) 02-96-0021 3 40.32 4 40.32 993230 IL 98 D/C All Hin D/C	3 AC Pats 5 12.09 37.71	3 39.75 4 39.75 (Hin Finly) ()	
3 37.59	9 19	20	21	22	7 46.36	8 36.88 37.70 6 38.52 5 39.34	·
4 37.66	27	999286 B/C		9 40.26 10 40.80 11 41.35 12 41.90	36.11	D/C All Min	
17	IL 69 D/C 153	1163404 1165777 D/C D/C	IL 45 D/C	1022675 D/C	8 31.27	4 54.05 \\ \\ \\ \\ \\ \\ \\ \\ \\ \\ \\ \\ \\	
1 37.71 513 D/C	IL 69 D/C	2 39.97 1 39.88	4 47.66 3 46.39 2 45.60 1 44.56 SS 9 D/C  SS 9	4 44.00 3 40.74 2 35.86 1 43.90 MS 1203 A 28814 D/C	1 31.13	3 54.15	
2 37.74		3 39.63 4 39.53	5 39.43 6 40.06 7 40.06	5 31.83 6 38.81	2 38.51 2 38.52 12.11 43.799 b/c		
3 37.76	30	8 40.39 7 41.39 6 41.69 5 42.69	1037566 D/C   	↓ <u> </u>	-26	25	
4 37.79	_	9 40.54 10 41.54 11 41.30 12 1061115 42.26	39.08 40.09	(Lsbi/Salable Min Dnly) 02-96-0021 Locatable Min	1053474 29814 D/C D/C All Nin		
4 37.75	1	1061115 42.26 D/C All Min	11 38.73 12 40.11 13 40.11 11. 98 D/C			1126683 D/C All Hin	
1 37.83	31	4 35.85 3 40.35 2 40.42 1 40.45	4 40.46 3 40.32 2 40.20 1 40.06 1037567 1112076 D/C All Hin				
2 37.86	(Min Dnly) B 02-88-0024	5 35.76	22 10				
3 37.93	1050995 D/C All Min 3	6 35.94 32	33	34	35	36	
ļ	(Min Only) 8 02-88-0024		ļ <u></u>			1	CURRENT TO BY 2/4/2000 RE
4 37.96	1078427 D/C All Min	7 36.11 SG 9/9/1926	IL 150 1113214 D/C D/C All Min		IL 445 D/C	SG 9/9/1926	Lat. 34°31'32° N
			- · · · · · · · · · · · · · · · · · · ·	**************************************	·	PHX 083307 OCD Recon	Long. 112° 38' 08" W
•			IQ 6 Q IQ 2Q		This posts	WARNING STATEMENT  olat is the Bureau's Record of Title, and should as a graphic diaplay of the township survey dat record no not reflect title changes which realy ha d by lateral movements of rivers or other bodies o to the cadastral surveys for official survey infor	be used to Rec. T.
			30 shoins	to the inch	ords ( effects Rafer	sereon do not reflect title changes which may ha d by lateral movements of rivers or other bodies o to the cadastral surveys for official survey info	Ne been of water.



ZOIL MAR - 4 P 2: 4.1
PHOENIX, ARIZONA

OB MAR 2011 PM 11 L



Burcau of Land MgT Minemals Division one N Central Ave Suite 800

## DEPARTMENT OF THE INTERIOR BUREAU OF LAND MANAGEME **MINING CLAIMS**

(LIVE) Serial Register Page Run Date/Time: 03/23/2011 05:13 PM

01 05-10-1872;017STAT0091;30USC26,28,34

Case Type 384101: LODE CLAIM Claim Name: UNCLE JOHN

Commodity:

Line Nr Remarks

Case Disposition: ACTIVE

**Serial Number** AMC406308

Page 1 of

**Lead File Number** 

AMC406308

Name & Address			Int Rel	% Interest
WHITEHEAD PHILIP	PO BOX 13	KIRKLAND, AZ 86332-0013	CLAIMANT	0.0000000
Mer Twp Rng Sec	Quadrant	District/Field Office	County	
14 0110N 0040W 023 14 0110N 0040W 026		HASSAYAMPA FIELD OFFICE HASSAYAMPA FIELD OFFICE	YAVAPAI YAVAPAI	
Act Date Cod	e Action	Action Remarks	Receipt Num	ber
01/24/2011 4 0 3	LOCATION DATE			
03/07/2011 395	RECORDATION NOTICE RECD	1	2305341	
03/07/2011 484	LOCATION YEAR / MAINTENA	ANCE 2011	2305341	
03/07/2011 501	ACCT ADV IN LEAD FILE	AMC406308;		
02/25/2011 4 0 4	COUNTY RECORDATION	0;4790;572		